# 2021 Q2 Map Data Release Notes

++++++

### **NORTH AMERICA**



DISCLAIMER: Not all data components are available in all products or solutions. Additional licenses may apply for specific data content.

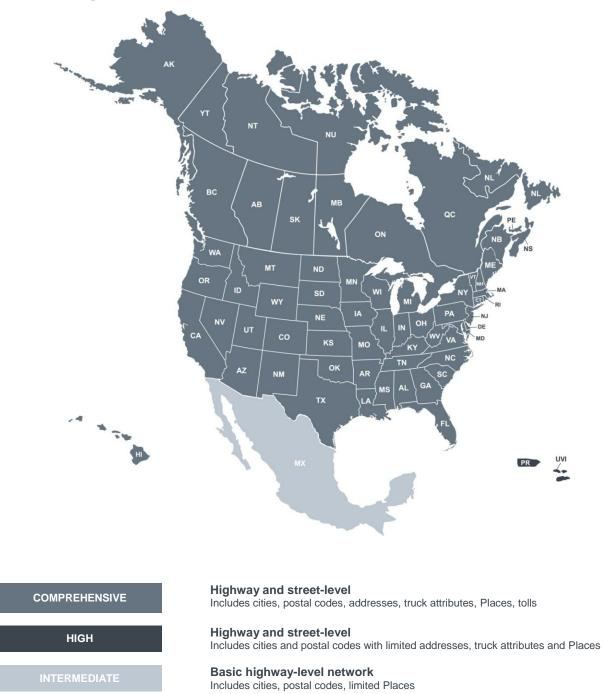
© 2021, Trimble Inc. All rights reserved Trimble, the Globe & Triangle Logo, PC\*MILER, CoPilot, Appian, and MileOn are trademarks of Trimble Inc., registered in the United States Patent and Trademark Office and/or in other countries. All other trademarks are the property of their respective owners.

### **Table of Contents**

1.	General Routing and Map Data	3
2.	ZIP/Postal Code & City Point Data	17
3.	SPLC Data	21
4.	Toll Data	23
5.	Places Data	26
6.	Energy Data	28
7.	Contact Information	31

# 2021 Q2 North America General Routing and Map Data

### **Coverage & Statistics**



		T-LEVEL K IN MILES		AY-LEVEL K IN MILES	LEVEL OF
	21Q2	previous	21Q2	previous	COVERAGE
UNITED STATES	6,984,745	6,709,641	870,248	869,842	Comprehensive
PUERTO RICO	26,028	26,028	3,079	3,080	High
US VIRGIN ISLANDS	1,386	1,386	199	199	High
CANADA	962,442	876,922	142,596	142,415	Comprehensive
MEXICO	368,077	368,077	98,589	98,589	Intermediate

	ADDRESS COVERAGE*		
	21Q2	previous quarter	
UNITED STATES	3,317,102 miles of addressed roads	3,319,189 miles of addressed roads	
PUERTO RICO	1,675 miles of addressed roads	1,675 miles of addressed roads	
US VIRGIN ISLANDS	I here are no addressed roads in the US Virgin Islands at this		
CANADA	288,493 miles of addressed roads	288,560 miles of addressed roads	
MEXICO There are no addressed roads in Mexico at this time		d roads in Mexico at this time	

\*Excludes highways and any other roads that don't have actual house numbers.

### **Summary of Key Updates**

Updates in this North America data release include:

- Updates to the road network were made in 146 counties
- 77 new construction road projects were added
- Truck attributes were updated; totaling more than 900,000 miles
- Truck through-travel restrictions were updated within 37 city limits
- Weight limits were updated in Manitoba, Texas
- 53' routing attribution was reviewed and updated in California, Idaho
- Tolls were updated to reflect new rates in California, Florida, New Jersey, New York, Texas, Virginia
- City points and postal codes were updated for the US and Canada
- **6,687 new POIs** added to the Places Database (3,896 distribution centers, 2,705 manufacturing plants, 2 weigh stations, and 84 truck stops)
- **6,337 new site locations** were coded (3,612 distribution centers, 2,631 manufacturing plants, 2 weigh stations, and 92 truck stops)
- More than 2,300 customer reported issues were fixed
- More than **400 miles of new highway-level** network was added to the United States

### **Select Regional Updates**

The release notes are grouped into the following regions. Please note that only select updates are summarized. Other enhancements may also be included in this release.



### ALASKA

Region	NEW CONSTRUCTION & OTHER UPDATES
	<ul> <li>Updates to the road network were made in the following county: Aleutians East Borough</li> </ul>
ALASKA	• <b>AK-2 and Chena Hot Springs Road Roundabouts</b> – The interchange of AK-2 and Chena Hot Springs Road has been reconfigured into a dumbbell interchange. Fairbanks, AK <i>64.888216N, 147.6226060W</i>

### **EASTERN** region

State	NEW CONSTRUCTION & OTHER UPDATES
DELAWARE	• <b>Airport Road Demolishment</b> – Airport Road demolished between eastbound and westbound lanes of US-202. Wilmington, DE 39.697983N, 75.601763W
MASSACHUSETTS	• Foxborough Boulevard and Forbes Boulevard Roundabout – The intersection of Foxborough Boulevard and Forbes Boulevard was reconfigured into a roundabout. Foxborough, MA <i>42.036432N</i> , <i>71.234597W</i>
MARYLAND	<ul> <li>Updates to the road network were made in the following county: Frederick</li> <li>I-68 and US-219 Interchange – I-68 and US-219 Interchange has been reconfigured from a diamond to a dumbbell interchange. Grantsville, MD 39.689169N, 79.104927W</li> </ul>
NEW YORK	<ul> <li>County Route 158 and County Route 19 Roundabout – The intersection of County Route 158 and County Route 19 has been reconfigured into a roundabout. Schenectady, NY <i>42.796456N, 73.854967W</i></li> <li>County Route 28 and Shortsville Road Roundabout – The intersection of County Route 28 and Shortsville Road has been reconfigured into a roundabout. Shortsville, NY <i>42.95597N, 77.27692W</i></li> </ul>
VIRGINIA	<ul> <li>I-64 and US-29 Interchange – The cloverleaf from southbound US-29 to eastbound I-64 was demolished and replaced by a left hand turn. Charlottesville, VA 38.020116N, 78.537997W</li> <li>Updates to the road network were made in the following counties: Caroline, Charlottesville, Fairfax City, Grayson, Greene, James City, King George, King William, Manassas City, Manassas Park City, Orange, Patrick, Pulaski, Roanoke City, Staunton</li> </ul>
WEST VIRGINIA	Updates to the road network were made in the following county:     Monongalia

State	TRUCK-SPECIFIC UPDATES
MARYLAND	• Truck through-travel restrictions were updated in the following areas: <b>Easton</b>
NEW YORK	Truck through-travel restrictions were updated in the following areas:     Tonawanda
PENNSYLVANIA	• Truck through-travel restrictions were updated in the following areas: Antrim

### HAWAII

There are no changes to report for this region.

### **MIDWEST region**

State	NEW CONSTRUCTION & OTHER UPDATES
ILLINOIS	<ul> <li>Updates to the road network were made in the following county: Lake</li> <li>Longmeadow Parkway Connector and Bolz Road Roundabout – The intersection of the Longmeadow Parkway Connector and Bolz Road was reconfigured into a roundabout. Carpentersville, IL 42.138666N, 88.270100W</li> <li>I-90 and I-290 Interchange – The interchange of I-90 and I-290 has been reconfigured with new ramps between I-90 westbound &amp; I-290 eastbound, I-290 westbound &amp; I-90 westbound and West Tilden Street to I-290 westbound. Chicago, IL 41.875623N, 87.645425W</li> </ul>
INDIANA	<ul> <li>Updates to the road network were made in the following counties: Lake, Marion, Monroe</li> <li>IN-2 and West County 100 South Roundabout – The intersection of IN-2 and West County 100 South was reconfigured into a roundabout. Valparaiso, IN <i>41.42057N, 87.124036W</i></li> <li>East 300 North and North County 800 East Roundabout – The intersection of East 300 North and North County 800 East was reconfigured into a roundabout. Brownsburg, IN <i>39.807027N, 86.381726W</i></li> <li>IN-144, IN-44 and Westview Drive Roundabout – The intersection of IN- 144, IN-44 and Westview Drive was reconfigured into a roundabout. Franklin, IN <i>39.482187N, 86.083094W</i></li> <li>Perry Worth Road and Mills Drive Roundabout – The intersection of Perry Worth Road and Mills Drive was reconfigured into a roundabout. Whitestown, IN <i>39.95013N, 86.349622W</i></li> <li>East Edgewood Avenue and North Five Points Road Roundabout – The intersection of East Edgewood Avenue and North Five Points Road was reconfigured into a roundabout. Indianapolis, IN <i>39.681277N, 86.044563W</i></li> <li>East Thompson Road, Shelbyville Road and South Sherman Drive Roundabout – The intersection of East Thompson Road, Shelbyville Road and South Sherman Drive was reconfigured into a roundabout. Indianapolis,</li> </ul>

	IN 20 604220N 86 101402W
	<ul> <li>IN 39.694239N, 86.101402W</li> <li>Arvin Drive, East Eastview Drive and North Hurricane Road Roundabout – The intersection of Arvin Drive, East Eastview Drive and North Hurricane Road was reconfigured into a roundabout. Franklin, IN 39.493523N, 86.041885W</li> <li>East Stop 11 Road and Five Points Road Roundabout – The intersection of East Stop 11 Road and Five Points Road Roundabout was reconfigured into a roundabout. Indianapolis, IN 39.651963N, 86.044512W</li> <li>East Stop 11 Road and Combs Road Roundabout – The intersection of East Stop 11 Road and Combs Road Roundabout – The intersection of East Stop 11 Road and Combs Road was reconfigured into a roundabout. Indianapolis, IN 39.651665N, 86.054035W</li> <li>West Lake Shore Drive and Cline Avenue Roundabout – The intersection of West Lake Shore Drive and Cline Avenue was reconfigured into a roundabout. Cedar Lake, IN 41.385289N, 87.431157W</li> <li>East 116th Street and North College Avenue was reconfigured into a roundabout. Carmel, IN 39.956458N, 86.14598W</li> <li>East 116th Street and South Guilford Road Roundabout – The intersection of East 116th Street and South Guilford Road was reconfigured into Roundabout. Carmel, IN 39.956483N, 86.141117W</li> </ul>
IOWA	<ul> <li>Southwest Arterial (US 52) Project – US-52 is a new six mile limit access highway between US-20 and US-61/US-151. Dubuque, IA 42.462754N, 90.726061W</li> </ul>
KENTUCKY	<ul> <li>Updates to the road network were made in the following counties: Madison, Scott</li> <li>I-65 Exit 114 – New diamond ramp structure at the junction of I-65 and Alpha Way. Shepherdsville, KY <i>37.978560N, 85.697609W</i></li> <li>Georgetown Bypass – New section of Georgetown Bypass now open to traffic between KY-32 and US-25. Georgetown, KY <i>38.258642N, 84.586948W</i></li> </ul>
MICHIGAN	<ul> <li>I-75 and MI-54 Roundabouts – The interchange of I-75 and MI-54 has been reconfigured with two roundabouts. Grand Blanc, MI <i>42.906072N</i>, 83.650552W</li> <li>Dort Highway – New section of highway between MI-54 and East Cook Road. Grand Blanc, MI <i>42.902907N</i>, 83.653019W</li> <li>East Cook Road and Dort Highway Roundabout – The intersection of East Cook Road and Dort Highway has been reconfigured into a roundabout. Grand Blanc, MI <i>42.901819N</i>, 83.652261W</li> <li>North Lakeshore Boulevard and Wright Street Roundabout – The intersection of North Lakeshore Boulevard and Wright Street was reconfigured into a roundabout. Marquette, MI <i>46.56442N</i>, 87.391413W</li> <li>MI-28 and County Route 58 Roundabout – The intersection of MI-28 and County Route 58 was reconfigured into a roundabout. Munising, MI <i>46.409757N</i>, 86.649964W</li> <li>Francis Street/Martin Luther King Jr Drive and West Morrell Street Roundabout – The intersection of Francis Street/Martin Luther King Jr Drive</li> </ul>

and West Morrell Street was reconfigured into a roundabout. Jackson, MI 42.240167N, 84.403852W
<ul> <li>West Textile Road and Woodland Drive East Roundabout – The intersection of West Textile Road and Woodland Drive was reconfigured into a roundabout. Ann Arbor, MI 42.199494N, 83.767551W</li> <li>Pontiac Trail and 7 Mile Road Roundabout – The intersection of Pontiac Trail and 7 Mile Road has been reconfigured into a roundabout. Salem, MI 42.413718N, 83.64645W</li> <li>Updates to the road network were made in the following counties: Lake of the Woods, Le Sueur, Mahnomen, Marshall, Meeker</li> <li>County Route 39 and County Route 42 Roundabout – The intersection of</li> </ul>
<ul> <li>County Route 39 and County Route 42 was reconfigured into a roundabout. Otsego, MN 45.281346N, 93.565529W</li> <li>County Route 39 and Page Avenue Northeast Roundabout – The intersection of County Route 39 and Page Avenue Northeast has been reconfigured into a roundabout. Otsego, MN 45.281297N, 93.575978W</li> <li>US-212 U-Turn – New U-Turn at the intersection of US-212 and Tacoma Avenue. Norwood Young America, MN 44.768809N, 93.910821W</li> <li>US-212 and Morse Street Intersection – US-212 and Morse Street Intersection modified from a 't' shaped junction to an eastbound US-212 to northbound Morse Street turn lane only. Norwood Young America, MN 44.772362N, 93.924756W</li> <li>MN-5 and County Route 33 Roundabout – The intersection of MN-5 and County Route 33 has been reconfigured into a roundabout. Norwood Young America, MN 44.77639N, 93.929302W</li> <li>US-169 and County Route 13 Reduced Conflict Intersection – The intersection of US-169 and County Route 13 has been reconfigured into a Reduced Conflict Intersection. Princeton, MN 45.624543N, 93.613617W</li> </ul>
• Updates to the road network were made in the following counties: Cape Girardeau, Clark, Crawford, Dallas, Johnson, Laclede, Lawrence, Macon, Madison, Maries, Marion, McDonald, Phelps, Pulaski, Putnam, Randolph, Ray, Reynolds, Saline, Shannon, St. Francois
<ul> <li>Updates to the road network were made in the following counties: Greene, Licking, Union</li> <li>US-42 and East Church Street Roundabout – The intersection of US-42 and East Church Street was reconfigured into a roundabout. Xenia, OH 39.687828N, 83.923609W</li> <li>OH-153, Harrisburg Road Northeast and Belden Avenue Northeast Roundabout – The intersection of OH-153, Harrisburg Road Northeast and Belden Avenue Northeast was reconfigured into a roundabout. Canton, OH 40.809181N, 81.349551W</li> <li>County Route 72 and County Route 10 Roundabout – The intersection of County Route 72 and County Route 10 has been reconfigured into a roundabout. Delaware, OH 40.239321N, 82.987291W</li> <li>Refugee Road and Fullers Way Roundabout – The intersection of</li> </ul>

	Refugee Road and Fullers Way has been reconfigured into a roundabout. Pickerington, OH 39.91060N, 82.79167W
	-
	Lesourdsville West Chester Road and Beckett Ridge Boulevard
	Roundabout – The intersection of Lesourdsville West Chester Road and
	Beckett Ridge Boulevard has been reconfigured into a roundabout. West
	Chester, OH 39.344477N, 84.416643W
	Glendale Milford Road, Lake Forest Drive and Summit Place
	<b>Roundabout</b> – The intersection of Glendale Milford Road, Lake Forest Drive and Summit Place was reconfigured into a roundabout. Blue Ash, OH 39.251737N, 84.384742W
	County Route 123, County Route 125 and Steitz Road Roundabout –
	The intersection of County Route 123, County Route 125 and Steitz Road
	was reconfigured into a roundabout. Powell, OH 40.217061N, 83.108714W
	County Route 86, County Route 6 and Friendsville Road Roundabout –
	The intersection of County Route 86, County Route 6 and Friendsville Road
	was reconfigured into a roundabout. Wooster, OH 40.857792N, 81.943006W
	Updates to the road network were made in the following county:
	Trempealeau
	• US-12, County Highway A and Fitzgerald Road Roundabout - The
	interchange of US-12, County Highway A and Fitzgerald Road was
WISCONSIN	reconfigured into a roundabout. Wisconsin Dells, WI 43.633372N,
WISCONSIN	89.790924W
	• US-18/US-151 and McKee Road Viaduct – The intersection of US-18/US-
	151 and Mckee Road was reconfigured into an above grade interchange.
	Fitchburg, WI 43.015477N, 89.472847W

State	TRUCK-SPECIFIC UPDATES
ILLINOIS	• Truck through-travel restrictions were updated in the following areas: Alsip, Burbank, Carmi, East Peoria
KENTUCKY	Truck through-travel restrictions were updated in the following areas:     Georgetown
MICHIGAN	• Truck through-travel restrictions were updated in the following areas: Ada, Alpine, Caledonia, East Grand Rapids
MINNESOTA	• Truck through-travel restrictions were updated in the following areas: Anoka, East Bethel
ОНЮ	Truck through-travel restrictions were updated in the following areas: East Liverpool

### **NORTHWEST** region

State	NEW CONSTRUCTION & OTHER UPDATES
OREGON	<ul> <li>Updates to the road network were made in the following counties: Deschutes, Lake</li> </ul>
WASHINGTON	<ul> <li>Updates to the road network were made in the following counties: Chelan, Jefferson, Klickitat, Lincoln, Pacific</li> <li>I-90 and North Barker Road Interchange – The interchange of I-90 and North Barker Road was reconfigured with two roundabouts. Spokane Valley, WA 47.665892N, 117.153727W</li> <li>I-5 and North Thorne Lane Southwest Roundabouts – The interchange of I-5 and North Thorne Lane Southwest was reconfigured with roundabouts and two overpasses. Tillicum, WA 47.12576N, 122.54266W</li> <li>WA-516 and 4th Avenue South Roundabout – The interchange of WA-516 and 4th Avenue South was reconfigured into a roundabout. Kent, WA 47.378069N, 122.237568W</li> </ul>

### **PLAINS and ROCKIES region**

State	NEW CONSTRUCTION & OTHER UPDATES
KANSAS	<ul> <li>Updates to the road network were made in the following county: Douglas</li> <li>US-50 and US-281 Roundabout – The intersection of US-50 and US-281 was reconfigured into a roundabout with an outer diamond loop for oversized trucks. St. John, KS 37.955777N, 98.747008W</li> </ul>
MONTANA	<ul> <li>US-2, Kirn Road and 13th Avenue East Roundabout – The intersection of US-2, Kirn Road and 13th Avenue East was reconfigured into a roundabout. Poplar, MT 48.114318N, 105.172459W</li> <li>US-2 and 5th Avenue East Roundabout – The intersection of US-2 and 5th Avenue East was reconfigured into a roundabout. Poplar, MT 48.114354N, 105.184466W</li> <li>I-15/I-90 Exit 122 Roundabout – The eastbound entrance and westbound exit of Exit 122 was reconfigured into a roundabout with MT-276 and Browns Gulch Road. Butte, MT 46.007612N, 112.610894W</li> <li>Broadus Interchange Project – The interchange of I-94 and MT-59 has been reconfigured from a diamond to a dumbbell interchange. Miles City, MT 46.394606N, 105.822556W</li> </ul>
NORTH DAKOTA	Updates to the road network were made in the following counties:     McKenzie, Williams
WYOMING	• Updates to the road network were made in the following counties: Albany,

Campbell, Carbon, Converse, Crook, Fremont, Johnson

State	TRUCK-SPECIFIC UPDATES
COLORADO	<ul> <li>Truck through-travel restrictions were updated in the following areas: Foxfield, Fruita</li> </ul>
IDAHO	• 53' routing attribution was reviewed and updated
KANSAS	<ul> <li>Truck through-travel restrictions were updated in the following areas: Arkansas City, Liberal, Newton</li> </ul>

### **SOUTH region**

State	NEW CONSTRUCTION & OTHER UPDATES
ALABAMA	• Updates to the road network were made in the following county: Limestone
ARKANSAS	Updates to the road network were made in the following county:     Washington
FLORIDA	<ul> <li>I-4 Ultimate (I-4 Exit 94) – I-4 Exit 94 was reconfigured from a diamond into a partial cloverleaf. Longwood, FL 28.692004N, -81.3897546W</li> <li>US-1/FL-5 and Matanzas Woods Parkway Roundabout – The intersection of US-1/FL-5 and Matanzas Wood Parkway was reconfigured into a roundabout. Palm Coast, FL 29.603132N, 81.282634W</li> </ul>
GEORGIA	<ul> <li>Updates to the road network were made in the following counties: Cherokee, Coffee, Colquitt, Cook, Crisp, Dodge, Dooly, Forsyth, Grady, Haralson, Jeff Davis, Oglethorpe, Rockdale, Stewart, Towns, Upson, Wilkes</li> </ul>
LOUISIANA	• LA-616, Forty Oaks Farm Road and Sherwood Drive Roundabout – The intersection of LA-616, Forty Oaks Farm Road and Sherwood Drive was reconfigured into a roundabout. West Monroe, LA 32.534065N, 92.191387W
NORTH CAROLINA	<ul> <li>US-15 and NC-56 Intersection Alignment – The intersection of US-15 and NC-56 has been realigned 400 feet to the north. Creedmoor, NC 36.123251N, 78.688791W</li> <li>US-70 and Lynn Road Realignment – The intersection of US-70 and Lynn Road was moved 1,600 to the south with Lynn Road now connecting to Pleasant Drive. Durham, NC 35.966269N, 78.845716W</li> </ul>
SOUTH CAROLINA	<ul> <li>US-21 and SC-5 Intersection – The intersection of US-21 and SC-5 was reconfigured from a 'Y' to a 't' shape. Rock Hill, SC 34.918126N, 80.993466W</li> <li>Aviation Parkway Roundabout – The intersection of Aviation Parkway and</li> </ul>

<ul> <li>the Aviation Parking Lot Access road was reconfigured into a roundabou Greer, SC 34.885647N, 82.215402W</li> <li>Bear Island Road Extension – Bear Island Road was extended betwee North Maple Street and Dovetail Circle. Summerville, SC 33.043087N, 80.172929W</li> <li>Updates to the road network were made in the following counties: Henry Jackson, Jefferson, Johnson, Lake, Lauderdale, Lawrence, Lewis, Lincoln, Macon, Madison, Marion, Maury, McMinn, McNairy, Meigs, Monroe, Moore, Morgan, Obion, Overton, Perry, Pickett, Polk, Rhea, Roane, Scott, Sequatchie, Smith, Stewart, Tipton, Trousdale, Unicoi Union, Van Buren, Warren, White, Williamson</li> <li>Updates to the road network were made in the following counties: Delta, Ector, Lynn, Travis</li> <li>Randol Mill Road and South Precinct Line Road Roundabout – The intersection of Randol Mill Road and South Precinct Line Road was reconfigured into a roundabout. Fort Worth, TX 32.779741N, 97.179068W</li> <li>Sachse Road, West Creek Lane and 5th Street Roundabout – The intersection of Sachse Road, West Creek Lane and 5th Street was reconfigured into a roundabout. Sachse, TX 32.973301N, 96.591581W</li> <li>Woodville Road and Woody Lane Roundabout – The intersection of Woodville Road and South Graves Street Roundabout – The intersection of Rockhill Road and South Graves Street Roundabout – The intersection of Rockhill Road and South Graves Street was reconfigured into a roundabout. McKinney, TX 33.19396N, 96.63221W</li> <li>Westcoat Drive and West McDonwell School Road was reconfigured into a roundabout Colleyville, TX 32.90474NN, 97.168095W</li> <li>Auburn Drive, Peters Colony Road and Quail Run Road Roundabou The intersection of Auburn Drive, Peters Colony Road and Quail Run Road Roundabou The intersection of Auburn Drive, Peters Colony Road and Quail Run Road Roundabou</li> </ul>		
<ul> <li>Bear Island Road Extension – Bear Island Road was extended betwee North Maple Street and Dovetail Circle. Summerville, SC 33.043087N, 80.172929W</li> <li>Updates to the road network were made in the following counties: Henry Jackson, Jefferson, Johnson, Lake, Lauderdale, Lawrence, Lewis, Lincoln, Macon, Madison, Marion, Maury, McMinn, McNairy, Meigs, Monroe, Moore, Morgan, Obion, Overon, Perry, Pickett, Polk, Rhea, Roane, Scott, Sequatchie, Smith, Stewart, Tipton, Trousdale, Unicoi Union, Van Buren, Warren, White, Williamson</li> <li>Updates to the road network were made in the following counties: Delta, Ector, Lynn, Travis</li> <li>Randol Mill Road and South Precinct Line Road Roundabout – The intersection of Randol Mill Road and South Precinct Line Road was reconfigured into a roundabout. Fort Worth, TX 32.779741N, 97.179068W</li> <li>Sachse Road, West Creek Lane and 5th Street was reconfigured into a roundabout. Sachse, TX 32.973301N, 96.591581W</li> <li>Woodville Road and Woody Lane Roundabout – The intersection of Woodville Road and South Graves Street Roundabout – The intersection of Nochill Road and South Graves Street was reconfigured into a roundabout. Bryan, TX 30.717046N, 96.382507W</li> <li>Rockhill Road and South Graves Street was reconfigured into a roundabout. Bryan, TX 30.717046N, 96.382507W</li> <li>Westcoat Drive and West McDonwell School Road Roundabout – The intersection of West McDonwell School Road Roundabout – The intersection of West McDonwell School Road Roundabout – The intersection of West on Drive and West McDonwell School Road Roundabout – The intersection of West McDonwell School Road Roundabout – The intersection of West on Drive and West McDonwell School Road Roundabout – The intersection of West Nest McDonwell School Road Roundabout – The intersection of West Nest McDonwell School Road Roundabout – The intersection of West Nest McDonwell School Road Roundabout – The intersection of West Nest McDonwell School Road Roundabout – The intersec</li></ul>		<b>.</b>
TENNESSEEJackson, Jefferson, Johnson, Lake, Lauderdale, Lawrence, Lewis, Lincoln, Macon, Madison, Marion, Maury, McMinn, McNairy, Meigs, Monroe, Moore, Morgan, Obion, Overton, Perry, Pickett, Polk, Rhea, Roane, Scott, Sequatchie, Smith, Stewart, Tipton, Trousdale, Unicoi Union, Van Buren, Warren, White, Williamson• Updates to the road network were made in the following counties: Delta, Ector, Lynn, Travis• Randol Mill Road and South Precinct Line Road Roundabout – The intersection of Randol Mill Road and South Precinct Line Road was reconfigured into a roundabout. Fort Worth, TX 32.779741N, 97.179068W• Sachse Road, West Creek Lane and 5th Street Roundabout – The intersection of Sachse Road, West Creek Lane and 5th Street was reconfigured into a roundabout. Sachse, TX 32.973301N, 96.591581W• Woodville Road and Woody Lane Roundabout – The intersection of Woodville Road and South Graves Street Roundabout – The intersection of Rockhill Road and South Graves Street Roundabout – The intersection of Rockhill Road and South Graves Street Roundabout – The intersection of Rockhill Road and South Graves Street Roundabout – The intersection of Rockhill Road and South Graves Street Roundabout – The intersection of Wost Coal Drive and West McDonwell School Road Roundabout – Th intersection of Westcoat Drive and West McDonwell School Road was reconfigured into a roundabout. Colleyville, TX 32.904474N, 97.166905W• Auburn Drive, Peters Colony Road and Quail Run Road Roundabout		<b>d Road Extension</b> – Bear Island Road was extended between le Street and Dovetail Circle. Summerville, SC 33.043087N,
<ul> <li>Fector, Lynn, Travis</li> <li>Randol Mill Road and South Precinct Line Road Roundabout – The intersection of Randol Mill Road and South Precinct Line Road was reconfigured into a roundabout. Fort Worth, TX 32.779741N, 97.179068W</li> <li>Sachse Road, West Creek Lane and 5th Street Roundabout – The intersection of Sachse Road, West Creek Lane and 5th Street was reconfigured into a roundabout. Sachse, TX 32.973301N, 96.591581W</li> <li>Woodville Road and Woody Lane Roundabout – The intersection of Woodville Road and Woody Lane was reconfigured into a roundabout. Bryan, TX 30.717046N, 96.385507W</li> <li>Rockhill Road and South Graves Street Roundabout – The intersection of Rockhill Road and South Graves Street was reconfigured into a roundabout. McKinney, TX 33.19396N, 96.63221W</li> <li>Westcoat Drive and West McDonwell School Road Roundabout – The intersection of Westcoat Drive and West McDonwell School Road was reconfigured into a roundabout. Colleyville, TX 32.904474N, 97.166905W</li> <li>Auburn Drive, Peters Colony Road and Quail Run Road Roundabout</li> </ul>	TENNESSEE	Jefferson, Johnson, Lake, Lauderdale, Lawrence, Lewis, lacon, Madison, Marion, Maury, McMinn, McNairy, Meigs, loore, Morgan, Obion, Overton, Perry, Pickett, Polk, Rhea, ott, Sequatchie, Smith, Stewart, Tipton, Trousdale, Unicoi,
<ul> <li>was reconfigured into a roundabout. Flower Mound, TX 33.035954N, 97.088451W</li> <li>Heights Drive and Commercial Drive Roundabout – The intersection of Heights Drive and Commercial Drive was reconfigured into a roundabout Harker Heights, TX 31.068854N, 97.671078W</li> <li>North Mays Street Extension – North Mays Street is now extended between Paloma Drive and Oakmont Drive. Round Rock, TX 30.548957 97.687650W</li> </ul>	TEXAS	II Road and South Precinct Line Road Roundabout – The n of Randol Mill Road and South Precinct Line Road was ed into a roundabout. Fort Worth, TX 32.779741N, 97.179068W Oad, West Creek Lane and 5th Street Roundabout – The n of Sachse Road, West Creek Lane and 5th Street was ed into a roundabout. Sachse, TX 32.973301N, 96.591581W Road and Woody Lane Roundabout – The intersection of Road and Woody Lane was reconfigured into a roundabout. 30.717046N, 96.385507W Coad and South Graves Street Roundabout – The intersection Road and South Graves Street was reconfigured into a t. McKinney, TX 33.19396N, 96.63221W Drive and West McDonwell School Road Roundabout – The n of Westcoat Drive and West McDonwell School Road was ed into a roundabout. Colleyville, TX 32.904474N, 97.166905W trive, Peters Colony Road and Quail Run Road figured into a roundabout. Flower Mound, TX 33.035954N, W rive and Commercial Drive Roundabout – The intersection of ive and Commercial Drive was reconfigured into a roundabout. ghts, TX 31.068854N, 97.671078W rs Street Extension – North Mays Street is now extended aloma Drive and Oakmont Drive. Round Rock, TX 30.548957N,

State	TRUCK-SPECIFIC UPDATES
ALABAMA	<ul> <li>Truck through-travel restrictions were updated in the following areas: Daphne, Fairfield, Helena, Killen, Roanoke</li> </ul>

ARKANSAS	Truck through-travel restrictions were updated in the following areas:     Helena-West Helena
FLORIDA	<ul> <li>Truck through-travel restrictions were updated in the following areas: Clearwater</li> </ul>
LOUISIANA	<ul> <li>Truck through-travel restrictions were updated in the following areas: Denham Springs</li> </ul>
TEXAS	Posted weight limits were reviewed and updated

### SOUTHWEST region

State	NEW CONSTRUCTION & OTHER UPDATES
ARIZONA	• Updates to the road network were made in the following county: Maricopa
CALIFORNIA	<ul> <li>Updates to the road network were made in the following counties: Fresno, Glenn, Inyo, Kern, Lassen, Mendocino, Modoc, Monterey, Siskiyou, Trinity</li> <li>CA-198, Hanford Armona Road and 13th Avenue Roundabout – The westbound ramps of CA-198, Hanford Armona Road and 13th Avenue was reconfigured into a roundabout. Armona, CA <i>36.314375N</i>, <i>119.69349W</i></li> <li>CA-89 and West Lake Boulevard Roundabout (Western Roundabout) – The intersection of CA-89 and West Lake Boulevard was reconfigured into a roundabout. Tahoe City, CA <i>39.164178N</i>, <i>120.149197W</i></li> <li>CA-89 and West Lake Boulevard Roundabout (Eastern Roundabout) – The intersection of CA-89 and West Lake Boulevard was reconfigured into a roundabout. Tahoe City, CA <i>39.162922N</i>, <i>120.144442W</i></li> <li>US-50 and CA-89 Roundabout – The intersection of US-50 and CA-89 was reconfigured into a roundabout. Meyers, CA <i>38.85096N</i>, <i>120.022379W</i></li> <li>CA-191 and Durham Pentz Road Roundabout – The intersection of CA-191 and Durham Pentz Road was reconfigured into a roundabout. Oroville, CA <i>39.647315N</i>, <i>121.63447W</i></li> </ul>
NEVADA	• Updates to the road network were made in the following county: Washoe

State	TRUCK-SPECIFIC UPDATES
ARIZONA	Truck through-travel restrictions were updated in the following areas:     Florence, Wellton
CALIFORNIA	<ul> <li>53' routing attribution was reviewed and updated</li> <li>Truck through-travel restrictions were updated in the following areas: Arroyo Grande, Atascadero, Hawaiian Gardens</li> </ul>

NEVADA	• Truck through-travel restrictions were updated in the following areas: Las
	Vegas, North Las Vegas

### CANADA

Province	NEW CONSTRUCTION & OTHER UPDATES
ALBERTA	<ul> <li>Updates to the road network were made in the following counties: Strathmore, Wetaskiwin</li> </ul>

Province	TRUCK-SPECIFIC UPDATES
ALBERTA	Truck through-travel restrictions were updated in the following areas:     Mackenzie County
MANITOBA	Posted weight limits were reviewed and updated
QUEBEC	Truck through-travel restrictions were updated in the following areas:     Beauharnois

### **MEXICO**

There are no changes to report for this region.

### **PUERTO RICO**

There are no changes to report for this region.

### **US VIRGIN ISLANDS**

There are no changes to report for this region.



# 2021 Q2 North America ZIP/Postal Code & City Point Data

### **Coverage & Statistics**

We maintain an extensive database of city points, ZIP codes, and postal codes in order to provide accurate geocoding in all of our products. This data currently covers:

Country	Number of City Points	Number of ZIP/Postal Codes	
UNITED STATES	190,577	51,205	
PUERTO RICO	2,274	207	
US VIRGIN ISLANDS	251	26	
CANADA	18,016	867,255	
MEXICO	56,977	199,733	

### **Summary of Updates**

Туре	Summary			
<ul> <li>4 new US zip codes or acceptable names</li> </ul>				
ADDITIONS • 3 Canadian postal codes added				
	2 new city point added			
	<ul> <li>4 U.S. zip codes changed to better align them with their service area</li> </ul>			
CHANGES	<ul> <li>17 Canadian postal code changed to better align with its service area</li> </ul>			
12 City points locations changed				
	<ul> <li>5 PO Box only designation</li> </ul>			
4 U.S. zip codes or acceptable names removed				
DELETIONS	<ul> <li>1 Erroneous city point removed</li> </ul>			

### **Additions**

These codes were added to the data as new codes or new acceptable names to an existing code or city location.

#### U.S. ZIP Codes Added:

- 07723 Ocean Twp, NJ, Monmouth
- 20882 Brookeville, MD, Montgomery
- 84629 Mount Pleasant, UT, Sanpete
- 84629 Mt Pleasant, UT, Sanpete

#### Canadian Postal Codes Added:

- H4B 5G0 Montreal, QC
- N8N 0H1 Tecumseh, ON
- R5R 0J3 Sunnyside, MB

#### City Points Added:

- Alabama ANG 115th Control Sq Fy8749, AL, Houston
- DFW Airport, TX, Tarrant

### Changes

#### U.S. ZIP Code Changes

#### **ZIP Code Location Adjustments:**

The locations of these postal codes were changed to better align them with their service area.

- 30608 Athens, GA, Clarke
- 79837 Dell City, TX, Hudspeth
- 86401 Kingman, AZ, Mohave
- 86402 Kingman, AZ, Mohave

#### Canadian Postal Code Changes

#### **Postal Code Location Adjustments:**

- K0E 1T0 Prescott, ON
- K0E 1T1 Johnstown, ON
- K0K 2K0 Madoc, ON
- S0K 3K0 Prud'homme, SK
- T0A 1V0 Grassland, AB
- T0A 2B0 Kikino, AB
- T0B 2V0 Lougheed, AB

- T0C 2M0 Sunnybrook, AB
- T0C 2X0 Winfield, AB
- T0G 1G0 Hondo, AB
- T0G 1W0 Pickardville, AB
- T0G 2G0 Tiger Lily, AB
- T0H 0B0 Bear Canyon, AB
- T0H 2J0 La Glace, AB
- V0C 1G0 Cecil Lake, BC
- V0C 2B0 Pink Mountain, BC
- V0C 2L0 Tomslake, BC

#### **City Point Changes**

#### **City Points Moved:**

The locations of these City Points were changed to better align them to a more geographical centralized location.

- Cecil Lake, BC, Peace River
- Duperow, SK, Biggar No 347
- Fox Lake, AB, Mackenzie County
- Grassland, AB, Athabasca County
- Johnstown, ON, Leeds and Grenville
- La Glace, AB, Grande Prairie County No 1
- Madoc, ON, Hastings
- Pink Mountain, BC, Peace River
- Prescott, ON, Leeds and Grenville
- Prud'homme, SK, Bayne No 371
- Sunnybrook, AB, Leduc County
- Winfield, AB, Wetaskiwin County No 10

### **Deletions**

These codes were removed from the data due to the code's official cancellation by the governing authority; removal of an erroneous duplicate point; a record with an erroneous county; a code's previously acceptable name that is no longer being accepted; or the removal of a record that is found to be a non-city.

#### **PO Box Only**

#### PO Box Only Changes:

PO Box only designations reflect ZIP codes serving PO Boxes with no carrier routes; these ZIP code points are treated as non-routable.

#### PO Box Only Designations:

- 30608 Athens, GA, Clarke
- 45777 Sharpsburg, OH, Athens
- 74043 Leonard, OK, Tulsa
- 77369 Rye, TX, Liberty
- 79837 Dell City, TX, Hudspeth

#### **U.S. ZIP Codes Removed**

- 27621 Raleigh, NC, Wake
- 33661 Tampa, FL, Hillsborough
- 55165 Saint Paul, MN, Dakota
- 55175 Saint Paul, MN, Dakota

#### **Erroneous City Points Removed:**

• Antioch, TN, Crockett



# 2021 Q2 North America SPLC Data

### **Coverage & Statistics**

Standard Point Location Codes (SPLC) are unique numbers assigned to locations originating and receiving freight in North America. Currently we have 112,507 SPLC codes in accordance with the National Motor Freight Traffic Association, which owns and maintains this data.

### **Summary of Updates**

Туре	Summary		
ADDITIONS	1 SPLC added		
CHANGES	<ul> <li>31 SPLC locations changed to better align them with their service area</li> <li>1 SPLC naming correction</li> </ul>		
DELETIONS	There are no deletions to report at this time		

### **Additions**

These codes were added to the data as new codes or a new acceptable name to an existing code.

• 799000241 309 AMARG Davis Monthan AFB, AZ, Pima

### Changes

The locations of these codes were changed to better align them with their service area.

#### **SPLC Location Corrections:**

- 040808000 Johnstown, ON, Leeds and Grenville
- 040816000 Prescott, ON, Leeds and Grenville
- 041574000 Madoc, ON, Hastings
- 065627000 Duperow, SK, Biggar No 347
- 067145000 Prud'homme, SK, Bayne No 371
- 076403000 Winfield, AB, Wetaskiwin County No 10
- 076475000 Sunnybrook, AB, Leduc County
- 078028000 Grassland, AB, Athabasca County
- 079036000 La Glace, AB, Grande Prairie County No 1

- 079282000 Fox Lake, AB, Mackenzie County
- 085546000 Cecil Lake, BC, Peace River
- 085579000 Pink Mountain, BC, Peace River
- 213696000 Valier, PA, Jefferson
- 237316000 Laytonsville, MD, Montgomery
- 355423000 Sharpsburg, OH, Athens
- 376970000 Vincennes, IN, Knox
- 378275000 Saint Anthony, IN, Dubois
- 378282000 Huntingburg, IN, Dubois
- 378420000 Petersburg, IN, Pike
- 378449000 Winslow, IN, Pike
- 416612000 New London, NC, Stanly
- 425710000 Rugby, TN, Morgan
- 516964000 Beulah, ND, Mercer
- 518432000 Glen Ullin, ND, Morton
- 518438000 Hebron, ND, Morton
- 518464000 New Salem, ND, Morton
- 622283000 Leonard, OK, Tulsa
- 645532000 Paulina, LA, St. James
- 684513000 Rye, TX, Liberty
- 696413000 Dell City, TX, Hudspeth
- 765622000 Fairview, UT, Sanpete-

#### SPLC Name Correction:

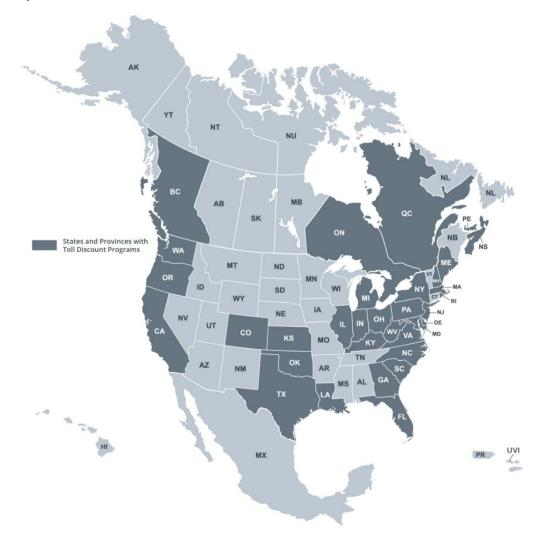
• 684914000 Petromax (3G8M1) Refining Dock, TX, Harris



# 2021 Q2 North America Toll Data

### **Coverage & Statistics**

We maintain 2960 physical toll plaza locations across North America. At each toll plaza, toll costs for cash and discount toll programs, ticket and barrier systems, time of day variations, and vehicle dimensions based on weight, axle count, and trailer count are modeled depending on how the tolling authority set rates.



### **Toll Discount Programs**

Many tolling authorities offer standard discount plans to receive discounted toll rates when traveling on participating roadways. Below is a list of the supported discount programs:

Discount Program	Valid In	Discount Program	Valid In
407 ETR Transponder	ON Canada	FasTrak	СА
A25 Transponder	QC Canada	GeauxPass	LA
A30 EXPRESS Transponder	QC Canada	Good To Go	WA
Beach Express GO VISIT	AL	GO-PASS	со
BreezeBy	OR	I-Pass	IL
Downbeach Express Pass	NJ	K-Tag	KS
E-Fast Pass	тх	Laredo Trade Tag	тх
E-Pass	ТХ	LeeWay	FL
E-Pass Canada	NS Canada	MACPASS	NS
ExpressPass	NY, ON Canada	NC Quick Pass	NC
EXpressToll	СО	NEXPRESS TOLL	MI, ON Canada
EZ Tag	ТХ	Palmetto Pass (PAL PASS)	SC
EZPass	DE, IL, IN, KY, ME, MD, MA, NH, NJ, NY, NC, OH, PA, RI, VA, WV	Peach Pass	GA
EZPass-MA	MA	PikePass	ОК
EZPass-MD	MD	RiverLink	IN, KY
EZPass-ME	ME	StraitPASS	PEI Canada
EZPass-NJ	NJ	SunPass	FL
EZPass-NY	NY	TollTag	LA, TX
EZPass-WV	WV	ТхТад	ТХ

### **Summary of Updates**

Region	Updates to Toll Road		
UNITED STATES			
NEW JERSEY	<ul> <li>I-78 Bridge - rates increase as of 4/11/2021</li> <li>Delaware Water Gap Toll Bridge - rates increase as of 4/11/2021</li> <li>Easton-Phillipsburg Bridge - rates increase as of 4/11/2021</li> <li>Milford-Montague Toll Bridge - rates increase as of 4/11/2021</li> <li>New Hope-Lambertville Bridge - rates increase as of 4/11/2021</li> <li>Portland-Columbia Bridge - rates increase as of 4/11/2021</li> <li>Scudder Falls Toll Bridge - rates increase as of 4/11/2021</li> </ul>		
NEW YORK	<ul> <li>Trenton-Morrisville Bridge - rates increase as of 4/11/2021</li> <li>Kingston Rhinecliff Bridge - rates increase for EZPass as of 5/1/2021</li> <li>Mid-Hudson Bridge - rates increase for EZPass as of 5/1/2021</li> <li>Newburgh-Beacon Bridge - rates increase for EZPass as of 5/1/2021</li> <li>Purple Heart Veterans Memorial Bridge - rates increase for EZPass as of 5/1/2021</li> <li>Rip Van Winkle Bridge - rates increase for EZPass as of 5/1/2021</li> <li>Thousand Island Bridge - rates increase as of 4/1/2021</li> </ul>		
VIRGINIA	<ul> <li>Chesapeake Expressway - rates increase as of 5/1/2021</li> <li>Dulles Greenway - rates increase as of 5/5/2021</li> <li>Veterans Bridge (Dominion Blvd) - rates increase as of 7/1/2021</li> </ul>		

### **Other Toll-Related Updates**

The following new road has been added to the map database along with their corresponding toll costs:

- In Florida, Selmon West Extension opened from 82.50675W, 27.892509N to 82.531952W, 27.888631N on 4/19/2021
- In Texas, **SH 249 Tollway** opened a new segment from *95.727312W, 30.222862N* to *95.835091W, 30.295572N* with 2 new toll plaza locations on 3/26/2021

Other toll related updates:

- In New York, AET started at the George Washington Bridge's Lower Level and Palisades Parkway entrances as of 12/23/2020
- EZPass-NY has been added as a new discount program for PC\*Miler v35 to accommodate different rates for EZPass and EZPass-NY



# 2021 Q2 North America Places Data

### **Coverage & Statistics**

Trimble MAPS products provide the ability to search, display and route to millions of business points of interest. Called "Places," these locations are verified by Infogroup®, a leading provider of business data. Trimble MAPS also maintains a unique set of truck-specific Places including truck stops, intermodal terminals, weigh stations and rest areas. Places are located strategically for truck access and provide a safe way for drivers to access businesses most relevant to them.

	CoPilot	CoPilot Truck	PC*MILER
NORTH AMERICA*	5,745,398	5,831,723	8,315,566

\* Most Place coverage currently limited to U.S. and Canada

### **Truck-Specific Places - Count per Category**

This list highlights exclusive Place types from the total Place data available in this dataset:

NUMBER OF PLACES				
BORDER CROSSINGS	3,072			
CAT SCALES™	1,861			
DIESEL EXHAUST FLUID	1,717			
DISTRIBUTION CENTERS	44,017			
MANUFACTURING PLANTS	25,937			
INTERMODAL FACILITIES	279			
LCV LOTS	60			
REST AREAS	2,935			
TRUCK STOPS	7,213			
TRUCK WASHES	627			
WALMART OVERNIGHT PARKING	1,457			
WEIGH STATIONS	1,047			

### **Summary of Updates**

 An update of all Infogroup<sup>®</sup> Places was conducted on all major Place categories in the U.S. and Canada including but not limited to: Hotels, Restaurants, Gas Stations, Entertainment, Medical and Retail.

### **Truck-Specific Place Updates**

This list highlights exclusive Place types from the total Place data available in this dataset:

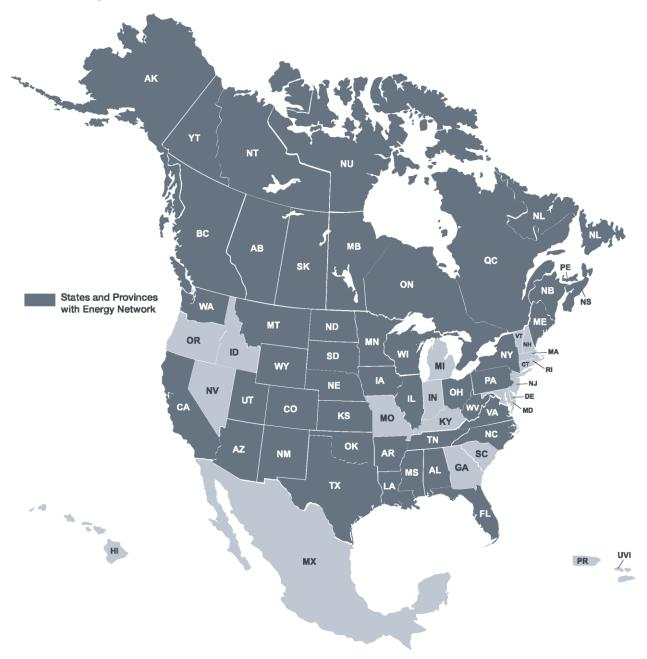
SELECT PLACE UPDATES				
BORDER CROSSINGS*	All border locations were updated			
DISTRIBUTION CENTERS	3,896 new locations were added to the database			
STATE WEIGH STATIONS	• 2 new locations were added to the database			
TRUCK STOPS	<ul> <li>84 new location was added to the database</li> </ul>			
MANUFACTURING PLANTS	2,705 new locations were added to the database			

\* Border defined as any changes in jurisdiction between states, provinces or countries.



# 2021 Q2 North America Energy Data

### **Coverage & Statistics**



The following states/provinces have existing energy network (lease roads) and Places:

REGION	NETWORK	PLACE TYPES		
		WELL	FACILITY	LAND SURVEY ADDRESS
UNITED STATES				
ALABAMA	✓			
ALASKA	✓	✓		
ARIZONA	✓			
ARKANSAS	$\checkmark$	$\checkmark$		✓
CALIFORNIA	✓	✓		$\checkmark$
COLORADO	✓	✓	✓	✓
FLORIDA	✓			
ILLINOIS	✓			
IOWA	✓			
KANSAS	✓	$\checkmark$		
LOUISIANA	$\checkmark$	$\checkmark$	✓	$\checkmark$
MAINE	✓			
MINNESOTA	✓			
MISSISSIPPI	✓	$\checkmark$		$\checkmark$
MONTANA	✓	$\checkmark$	✓	$\checkmark$
NEBRASKA	✓			
NEW MEXICO	✓	✓	✓	✓
NEW YORK	✓	✓		
NORTH	$\checkmark$			
CAROLINA				
NORTH DAKOTA	✓	✓	✓	✓
OHIO	✓	✓		✓
OKLAHOMA	✓	✓	✓	✓
PENNSYLVANIA	✓	✓		
SOUTH DAKOTA	✓			
TENNESSEE	✓			
TEXAS	✓	✓		
UTAH	✓	✓	✓	✓
VIRGINIA	✓			
WASHINGTON	✓			
WEST VIRGINIA	✓	✓		
WISCONSIN	✓			
WYOMING	✓	✓	✓	✓
CANADA				
ALBERTA	✓	✓	<ul> <li>✓</li> </ul>	✓
BRITISH	$\checkmark$	✓	✓	$\checkmark$
COLUMBIA				
MANITOBA	✓	✓		✓
NEW	$\checkmark$			
BRUNSWICK				
NEW LABRADOR	✓			

NORTHWEST			
TERRITORIES	v		
NOVA SCOTIA	✓		
NUNAVUT	$\checkmark$		
ONTARIO	$\checkmark$		
PRINCE EDWARD			
ISLAND	v		
QUEBEC			
SASKATCHEWAN	✓	✓	$\checkmark$
YUKON			
TERRITORY	•		

### **Summary of Updates**

Energy Network has been updated in Alabama, Alaska, Alberta, Arizona, British Columbia, California, Colorado, Florida, Illinois, Iowa, Kansas, Louisiana, Manitoba, Maine, Minnesota, Mississippi, Montana, New Brunswick, Nebraska,New Mexico, New York, New Labrador, North Carolina, North Dakota, Northwest Territories, Nova Scotia, Nunavut, Ohio, Oklahoma, Ontario, Pennsylvania, Prince Edward Island, Quebec, Saskatchewan, South Dakota, Tennessee, Texas, Utah, Virginia, West Virginia, Wisconsin, Wyoming and Yukon Territory.





### Contact

#### **PC\*MILER Technical Support**

- H: 8:00 AM 5:00 PM Eastern Time, Monday-Friday, except U.S. holidays
- P: 800-377-6453, ext. 2
- P: 609-683-0220, ext. 2 (outside the U.S.)
- W: https://support.pcmiler.com

#### **PC\*MILER Sales**

- H: 9:00 AM 5:00 PM Eastern Time, Monday-Friday, except U.S. holidays
- P. 800-377-6453, ext. 1
- **P:** 609-683-0220, ext. 1 (outside the U.S.)
- W: Contact Us

### **About Trimble MAPS**

Trimble MAPS provides global map-centric technology dedicated to transforming journeys through innovative routing, scheduling, visualization and navigation solutions. Built on map data and a routing engine designed specifically for commercial vehicles, its development platform and trusted products are made for a broad range of industries, workforces and fleets of all sizes. The Trimble MAPS brands including PC\*MILER, CoPilot and Appian are the foundation for safe and efficient journeys worldwide—one driver, one vehicle, one fleet at a time. Trimble MAPS is a Division of Trimble: maps.trimble.com.



**MAPS** | Maps & Applications for Professional Solutions