2022 Q2 Map Data Release Notes

+ + + + + + +

+++++

NORTH AMERICA



DISCLAIMER: Not all data components are available in all products or solutions. Additional licenses may apply for specific data content.

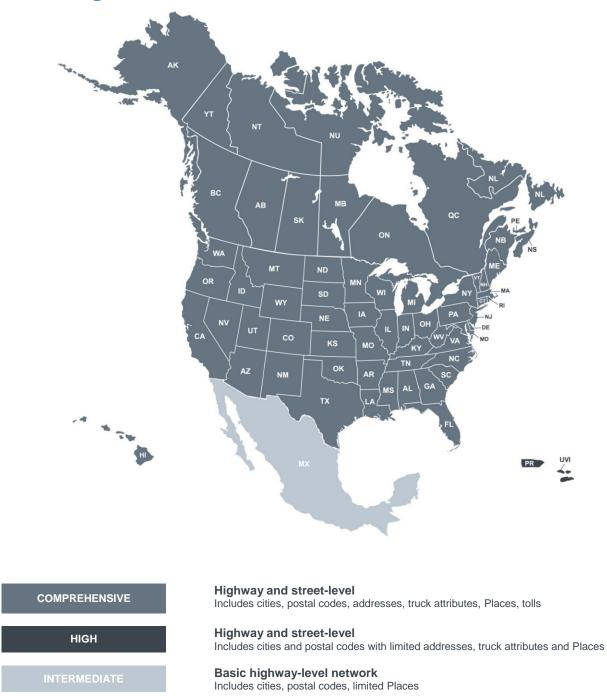
© 2019, Trimble Inc. All rights reserved Trimble, the Globe & Triangle Logo, PC*MILER, CoPilot, Appian, and MileOn are trademarks of Trimble Inc., registered in the United States Patent and Trademark Office and/or in other countries. All other trademarks are the property of their respective owners.

Table of Contents

1.	General Routing and Map Data	3
2.	ZIP/Postal Code & City Point Data	18
3.	SPLC Data	20
4.	Toll Data	23
5.	Places Data	26
6.	Energy Data	28
7.	Contact Information	31

Image: Second system2022 Q2 North AmericaGeneral Routing and Map Data

Coverage & Statistics



		T-LEVEL K IN MILES		AY-LEVEL K IN MILES	LEVEL OF
	22Q2	previous	22Q2	previous	COVERAGE
UNITED STATES	7,043,580	7,040,597	873,399	872,984	Comprehensive
PUERTO RICO	26,024	26,024	3,079	3,079	High
US VIRGIN ISLANDS	1,386	1,386	199	199	High
CANADA	964,979	964,742	143,254	143,215	Comprehensive
MEXICO	368,101	368,099	98,597	98,597	Intermediate

	ADDRESS COVERAGE*		
	22Q2	previous quarter	
UNITED STATES	3,325,175 miles of addressed roads	3,324,169 miles of addressed roads	
PUERTO RICO	1,675 miles of addressed roads	1,675 miles of addressed roads	
US VIRGIN ISLANDS There are no addressed roads in the US Virgin I		s in the US Virgin Islands at this time	
CANADA	288,894 miles of addressed roads	288,886 miles of addressed roads	
MEXICO There are no addressed roads in Mexico at this til		d roads in Mexico at this time	

*Excludes highways and any other roads that don't have actual house numbers.

Summary of Key Updates

Updates in this North America data release include:

- Updates to the road network were made in 274 counties
- **51** new construction road projects were added
- Truck attributes were updated; totaling more than 900,000 miles
- Truck through-travel restrictions were updated within 150 city limits
- Weight limits were updated in California, Georgia, New Brunswick, Newfoundland and Labrador, Indiana & Prince Edward Island
- Posted vertical clearances were reviewed and updated in Louisiana
- Tolls were updated to reflect new rates in New York & Ontario
- City points and postal codes were updated for the US and Canada
- **5,095 new POIs** added to the Places Database (1,833 distribution centers, 2,356 retail storefront, 894 manufacturing plants, 2 weigh station, and 10 truck stops)
- 4,697 new site locations were coded (1,714 distribution centers, 2,103 retail storefront, 842 manufacturing plants, 2 weigh station, and 36 truck stops)
- More than 2,200 customer reported issues were fixed
- More than **400 miles of new highway-level** network was added to the United States

Select Regional Updates

The release notes are grouped into the following regions. Please note that only select updates are summarized. Other enhancements may also be included in this release.



ALASKA

Region	TRUCK-SPECIFIC UPDATES
ALASKA	 Updates to the road network were made in the following counties: Juneau City and Borough, Northwest Arctic Borough, Sitka City and Borough

EASTERN region

State	NEW CONSTRUCTION & OTHER UPDATES
DELAWARE	• Updates to the road network were made in the following county: New Castle
MASSACHUSETTS	• MA-28 and Barn Hill Road Roundabout – The intersection of MA-28 and Barn Hill Road was reconfigured into a roundabout. Chatham, MA <i>41.682462N, 69.991784W</i>
MARYLAND	Updates to the road network were made in the following counties: Calvert, Cecil, Montgomery, Prince Georges
NEW HAMPSHIRE	• Updates to the road network were made in the following county: Merrimack
NEW JERSEY	• Updates to the road network were made in the following county: Monmouth
NEW YORK	 Updates to the road network were made in the following counties: Nassau, Richmond, Rockland, Saratoga, Schenectady, Suffolk, Sullivan, Westchester I-87 Exit 17 – The interchange of I-87 and US-9 has been reconfigured. Gansevoort, NY 43.235522N, 73.69238W I-81 Exit 5 Roundabout – The intersection of I-81's northbound ramps and US-11 was reconfigured into a roundabout. Binghamton, NY 42.123344N, 75.9045W
PENNSYLVANIA	 Updates to the road network were made in the following counties: Allegheny, Centre, Chester, Erie, Lancaster, Montgomery, Schuylkill, York Scalp Avenue and PA-756 Roundabout – The interchange of Scalp Avenue and PA-756 was reconfigured into a roundabout. Johnstown, PA 40.29422N, 78.871832W
VERMONT	• Updates to the road network were made in the following county: Chittenden
VIRGINIA	Updates to the road network were made in the following counties: Albemarle, Falls Church, Roanoke

	 VA-622 (Lynbrook Road) Realignment – Realigned VA-622 (Lynbrook Road) between Meadowbrook Lane and Lawyers Road. Rustburg, VA 37.292656N, 79.198502W
WEST VIRGINIA	 Updates to the road network were made in the following counties: Logan, Mingo, Nicholas, Tyler US-119 and Oakwood Road Reduced Conflict Intersection – US-119 and Oakwood Road was reconfigured from a 't' shape intersection to an reduced conflict intersection. Charleston, WV 38.341501N, 81.663345W

State	TRUCK-SPECIFIC UPDATES
MASSACHUSETTS	• Truck through-travel restrictions were updated in the following areas: Salem
MAINE	• Truck through-travel restrictions were updated in the following areas: Kittery
NEW JERSEY	• Truck through-travel restrictions were updated in the following areas: Neptune City, Ocean (Ocean Co), Palmyra, Pilesgrove, Plumsted, Point Pleasant Beach, South Bound Brook, Spotswood, Swedesboro, Tewksbury
NEW YORK	• Truck through-travel restrictions were updated in the following areas: Attica, Elbridge, Kinderhook
PENNSYLVANIA	Truck through-travel restrictions were updated in the following areas: Carnegie, Downington, Kennet Square, Ohio
VERMONT	 Truck through-travel restrictions were updated in the following areas: Lyndon, Middlebury, Shelburne, Waterbury
VIRGINIA	• Truck through-travel restrictions were updated in the following areas: Ashland, Covington, Dumfries Franklin, Galax, Luray, Purcellville, Rocky Mount, South Boston, Vinton,k Warrenton

HAWAII.

State	NEW CONSTRUCTION & OTHER UPDATES
HAWAII	• Updates to the road network were made in the following county: Kalawao

MIDWEST region

State	NEW CONSTRUCTION & OTHER UPDATES
ILLINOIS	Updates to the road network were made in the following counties: Clinton, Kane
INDIANA	 Updates to the road network were made in the following counties: Clinton, Delaware, Johnson, Parke West Fairview Road and North Peterman Road Roundabout – The intersection of West Fairview Road and North Peterman Road was reconfigured into a roundabout. Greenwood, IN <i>39.620084N, 86.177437W</i> South County Road 600 East and East County Road 600 South Roundabout – The intersection of South County Road 600 East and East County Road 600 South was reconfigured into a roundabout. Cartersburg, IN <i>39.674565N, 86.418611W</i> Colorado Street and East 69th Avenue Roundabout – The intersection of Colorado Street and East 69th Avenue was reconfigured into a roundabout. Merrillville, IN <i>41.492513N, 87.297457W</i>
IOWA	Updates to the road network were made in the following counties: Allamakee, Calhoun, Clayton, Grundy, Iowa, Jones, Mills, Osceola, Palo Alto, Scott, Webster
KENTUCKY	 Updates to the road network were made in the following county: Kenton I-165 Exit 7 – The junction of I-165 and US-231 was reconfigured from a cloverleaf to a diamond interchange. Bowling Green, KY 36.992371N, 86.504071W
MICHIGAN	 Updates to the road network were made in the following counties: Antrim, Berrien, Cheboygan, Emmet, Genesee, Lake, Ogemaw, Otsego, Washtenaw East Grand Blanc Road and Embury Road Roundabout – The intersection of East Grand Blanc Road and Embury Road was reconfigured into a roundabout. Grand Blanc, MI <i>42.91698N</i>, <i>83.646593W</i> MI-37 and Vance Road Roundabout – The intersection of MI-37 and Vance Road was reconfigured into a roundabout. Traverse City, MI <i>44.657512N</i>, <i>85.656229W</i> I-75 Exit 116 and West Bristol Road Roundabout – The intersection of I- 75 Exit 116 northbound off ramp and West Bristol Road was reconfigured into a roundabout. Flint, MI <i>42.973485N</i>, <i>83.723737W</i>
MINNESOTA	Updates to the road network were made in the following counties: Aitkin, Carlton, Dodge, Grant, Hennepin, Polk, Wright
MISSOURI	 Updates to the road network were made in the following counties: Gentry, Harrison, St. Clair MO-364 Exit 6 and Gutermuth Road Roundabout – The intersection of

	MO-364 Exit 6 and Gutermuth Road was reconfigured into a roundabout.
	Cottleville, MO 38.734935N, 90.665913W
	 Gutermuth Road and Cottleville Trails Drive Roundabout – The
	intersection of Gutermuth Road and Cottleville Trails Drive was reconfigured
	into a roundabout. Cottleville, MO 38.73696N, 90.665327W
	• Updates to the road network were made in the following county: Butler
	West Road and Dry Fork Road Roundabout – The intersection of West
	Road and Dry Fork Road was reconfigured into a roundabout. Harrison, OH 39.254669N, 84.767025W
	• OH-161 and County Route 39 Roundabout – The intersection of OH-161
	and County Route 39 was reconfigured into a roundabout. Dublin, OH
	40.107139N, 83.190279W
	County Route 11, Barret Road and Western Row Road Roundabout –
OHIO	The intersection of County Route 11, Barret Road and Western Row was reconfigured into a roundabout. Mason, OH 39.337096N, 84.349222W
	 OH-3 and OH-162 Roundabout – The intersection of OH-3 and OH-162
	was reconfigured into a roundabout. Medina, OH 41.106653N,
	81.863964W
	• I-80 Exit 91 and OH-53 Roundabout – The partial cloverleaf interchange of
	I-80 and OH-53 has been reconfigured into a roundabout. Fremont, OH
	41.401329N, 83.104672W
	 Updates to the road network were made in the following counties: Lincoln,
WISCONSIN	 Updates to the road network were made in the following counties: Lincoln, Manitowoc, Milwaukee, Outagamie, Walworth, Waupaca
Meconolia	Maintowot, Milwaukee, Outagaine, Walworth, Waupata

State	TRUCK-SPECIFIC UPDATES
ОНЮ	 Truck through-travel restrictions were updated in the following areas: Olmsted Falls
WISCONSIN	 Truck through-travel restrictions were updated in the following areas: Pewaukee

NORTHWEST region

State	NEW CONSTRUCTION & OTHER UPDATES	
OREGON	 Updates to the road network were made in the following counties: Clackamas, Curry, Marion, Tillamook 	
WASHINGTON	Updates to the road network were made in the following counties: Benton, Chelan, Pierce, Yakima	

State	TRUCK-SPECIFIC UPDATES
OREGON	 Truck through-travel restrictions were updated in the following areas: Silverton
WASHINGTON	 Truck through-travel restrictions were updated in the following areas: Chehalis, Gig Harbor, Hoquiam, Poulsbo, Ridgefield, Selah, Shelton, Sultan

PLAINS and ROCKIES region

State	NEW CONSTRUCTION & OTHER UPDATES
COLORADO	 Updates to the road network were made in the following counties: Boulder, Clear Creek, Delta, Grand, Hinsdale, Larimer, Ouray, Rio Blanco, San Miguel, Weld, Yuma Pierce Street and West 24th Avenue Roundabout – The intersection of Pierce Street and West 24th Avenue was reconfigured into a roundabout. Edgewater, CO 39.751179N, 105.072079W
IDAHO	• Updates to the road network were made in the following county: Canyon
KANSAS	 Updates to the road network were made in the following counties: Butler, Comanche, Hamilton, Hodgeman, Lincoln, Lyon, Nemaha, Phillips, Rush, Shawnee, Stafford Southeast 47th Street, Southeast West Edge Road and Southeast Berryton Road Roundabout – The intersection of Southeast 47th Street, Southeast West Edge Road and Southeast Berryton Road was reconfigured into a roundabout. Topeka, KS 38.986124N, 95.632995W
MONTANA	• Updates to the road network were made in the following county: Missoula
NEBRASKA	• Updates to the road network were made in the following county: Hamilton
NORTH DAKOTA	 Updates to the road network were made in the following counties: Cass, Stark

State	TRUCK-SPECIFIC UPDATES
KANSAS	Truck through-travel restrictions were updated in the following areas: Augusta, Chanute
MONTANA	Truck through-travel restrictions were updated in the following areas: Columbia Falls, Miles City

NEBRASKA	Truck through-travel restrictions were updated in the following areas: Alliance, Bennington, Plattsmouth
SOUTH DAKOTA	 Truck through-travel restrictions were updated in the following areas: Sturgis
WYOMING	Truck through-travel restrictions were updated in the following areas: Jackson, Rawlins

SOUTH region

State	NEW CONSTRUCTION & OTHER UPDATES
ALABAMA	• Updates to the road network were made in the following counties: Autauga, Barbour, Bibb, Blount, Chambers, Choctaw, Clay, Conecuh, Coosa, Crenshaw, Greene, Houston, Jackson, Madison, Mobile
ARKANSAS	 Updates to the road network were made in the following counties: Craighead, Greene, Lonoke, Miller
FLORIDA	 Updates to the road network were made in the following counties: Brevard, Broward, Franklin, Indian River, Marion, Palm Beach, Polk, St. Johns I-4 Exit 92 – The interchange of I-4 and FL-436 was reconfigured into a single point urban interchange. Altamonte Springs, FL 28.662000N , <i>81.388634W</i> FL-836 and FL-821 Interchange – The interchange of FL-836 and FL-821 was reconfigured with a new flyover between westbound FL-836 to southbound FL-821. Miami, FL <i>80.385222W</i>, <i>25.776377N</i> FL-836 and Northwest 87th Avenue Interchange – The interchange of FL- 836 and Northwest 87th Avenue uses reconfigured with new collector- distributer lanes. Miami, <i>FL 25.782009N</i>, <i>80.336718W</i> I-75 and FL-56 Diverging Diamond Interchange – The interchange of I-75 and FL-56 was reconfigured from a diamond to a diverging diamond interchange. Wesley Chapel, FL <i>28.194185N</i>, <i>82.384071W</i> I-75 and FL-200 Diverging Diamond Interchange – The interchange of I- 75 and FL-200 was reconfigured from a diamond to a diverging diamond interchange. Yulee, FL <i>30.619383N</i>, <i>81.649943W</i> FL-202 and Worrall Way Ramp – New pair of fand on ramps connecting westbound FL-202 to Mayo Boulevard. Jacksonville, FL <i>30.25639N</i>, <i>81.443648W</i> 19th Street East closed – The section of 19th Street that viaducts underneath I-75 has been permanently closed. Ellenton, FL <i>27.529416N</i>, <i>82.507963W</i> FL-46 – FL-46 is now in its finial configuration between County Route 46A and North Center Road. Sorrento, FL <i>28.815005N</i>, <i>81.420375W</i> FL-46 and Osprey Hammock Trail Roundabout – The intersection of FL- 46 and Osprey Hammock Trail was reconfigured into a roundabout.

	Sorrento, FL 28.815024N, 81.413122W
	 FL-46 and Longwood Markham Road Roundabout – The intersection of FL-46 and Longwood Markham Road was reconfigured into a roundabout. Sorrento, FL 28.814913N, 81.405687W FL-46 and Yankee Lake Road Roundabout – The intersection of FL-46 and Yankee Lake Road was reconfigured into a roundabout. Sorrento, FL 28.814888N, 81.401147W FL-46 and Lake Markham Road – The intersection of FL-46 and Lake Markham Road was reconfigured into a roundabout. Sorrento, FL 28.813464N, 81.387991W FL-46 and Glade View Drive – The intersection of FL-46 and Glade View Drive was reconfigured into a roundabout. Sorrento, FL 28.81295N, 81.377214W
GEORGIA	 Updates to the road network were made in the following counties: Coweta, Decatur, Dougherty, Habersham, Henry, Oconee, Polk, Rabun, Terrell, Union, Webster US-25/US-301, GA-196 and County Route 322 Roundabout – The intersection of US-25/US-301, GA-196 and County Route 322 was reconfigured into a roundabout. Glenville, GA 31.91264N, 81.941587W I-85 and GA-324 Interchange – A new interchange at I-85 and GA-324 is now open to traffic. Buford, GA 34.063312N, 83.947048W GA-92 Realignment – Major realignment of GA-92 thru the town of Douglasville between Duralee Lane and Malone Road. Douglasville, GA 33.757028N, 84.735609W
LOUISIANA	 Updates to the road network were made in the following counties: East Baton Rouge, Grant, Jackson, Jefferson Davis, Pointe Coupee, Sabine, St. Helena, Winn
MISSISSIPPI	Updates to the road network were made in the following county: De Soto
NORTH CAROLINA	 Updates to the road network were made in the following counties: Bertie, Carteret, Forsyth, Rockingham Rodanthe Bridge – New bridge between the town of Rodanthe to Pea Island National Wildlife Refuge. Rodanthe, NC 35.610842N, 75.474671W Louis Stephens Drive Extension – Louis Stephens Drive was extended form Parkside Valley Drive and O'Kelly Chapel Road. Cary, NC 35.844009N, 78.877109W Ready Creek Road, East Dynasty Drive and Electra Drive Roundabout – The intersection of Ready Creek Road, East Dynasty Drive and Electra Drive was reconfigured into a roundabout. Cary, NC 35.80775N, 78.77099W Raeford Road and South Reilly Road Roundabout – The intersection of Raeford Road and South Reilly Road was reconfigured into a roundabout. Fayetteville, NC 35.033348N, 79.034712W South Reilly Road Roundabouts – Two new roundabouts along South Reilly Road at the future interchange of I-295. Fayetteville, NC 34.921661N,

	 78.978312W Baux Mountain Road Roundabouts – Two new roundabouts along Baux Mountain road at the future interchange of I-74. Winston-Salem, NC 36.183161N, 80.222948W
OKLAHOMA	• Updates to the road network were made in the following county: Rogers
SOUTH CAROLINA	 Updates to the road network were made in the following counties: Aiken, Anderson, Dorchester, Greenville, Kershaw, Lancaster, Richland, York I-85 Exit 83 – New partial cloverleaf between I-85 and SC-110. Cowpens, SC 35.046419N, 81.817927W Bud Arthur Bridge Road Realignment – Bud Arthur Bridge Road was realigned 400 feet to the southeast. Cowpens, SC 35.042178N, 81.817192W I-85 Exit 85 – The junction of I-85 and Macedonia Road has been reconfigured into a wide diamond interchange. Gaffney, SC 35.071716N, 81.760531W SC-187 and County Route 34 Roundabout – The intersection of SC-187 and County Route 34 was reconfigured into a roundabout. Anderson, SC 34.507881N, 82.76225W
TENNESSEE	 Updates to the road network were made in the following counties: Blount, Bradley, Cumberland, Davidson, DeKalb, Fayette, Jefferson, Loudon, Maury, Montgomery, Rutherford, Sumner, Washington, Wayne, Wilson I-24 Exit 60 Diverging Diamond Interchange – The interchange of I-24 and Hickory Hollow Parkway is reconfigured into a diverging diamond interchange. Nashville, TN 36.039638N, 86.649083W
TEXAS	Updates to the road network were made in the following counties: Anderson, Bastrop, Bowie, Cameron, Chambers, Comal, El Paso, Fort Bend, Grimes, Hardin, Hays, Hidalgo, Hopkins, Karnes, Liberty, Madison, Marion, McLennan, Montgomery, Randall, Smith, Travis, Waller, Wilson

State	TRUCK-SPECIFIC UPDATES
ARKANSAS	 Truck through-travel restrictions were updated in the following areas: Barling, Blytheville, Camden
GEORGIA	 Posted weight limits were reviewed and updated Truck through-travel restrictions were updated in the following areas: Byron
LOUISIANA	 Posted vertical clearances were reviewed and updated Truck through-travel restrictions were updated in the following areas: Berwick, Gonzales, Harahan, Jonesboro, Kaplan, Leesville, Mansfield, Patternson, Plaquemine, Ponchatoula, Rayne, Winnfield, Winnsboro

MISSISSIPPI	Truck through-travel restrictions were updated in the following areas: Batesville, Bay St Louis
NORTH CAROLINA	Truck through-travel restrictions were updated in the following areas: Carolina Beach, Gibsonville, Hamlet, Mocksville, Roxboro, Selma, Siler City
OKLAHOMA	 Truck through-travel restrictions were updated in the following areas: Kingfisher
TENNESSEE	Truck through-travel restrictions were updated in the following areas: Clinton, Dayton, Savannah
TEXAS	• Truck through-travel restrictions were updated in the following areas: Bellmead, Bowie, Bridge City, Bridgeport, Brownfield, Buda, Bulverde, Burnet, Celina, Coleman, Commerce, Fair Oaks Ranch, Fairview, Hitchcock, Hutchins, Jasper, Kaufman, Kennedale, Kermit, La Grange, Lacy-Lakeview, Lampasas, Lindale, Luling, Melissa, Mexia, Port Isabel, Post, Richland Hills, Rockport, Sanger, Sealy, Selma, Silsbee, Sinton, Terrell Hills, Tulia, Wake Village, Windcrest

SOUTHWEST region

State	NEW CONSTRUCTION & OTHER UPDATES
ARIZONA	• Updates to the road network were made in the following counties: Cochise, Santa Cruz, Yavapai
CALIFORNIA	 Updates to the road network were made in the following counties: Mono, Napa, San Benito, Shasta
NEW MEXICO	Updates to the road network were made in the following counties: Cibola, De Baca, Taos
UTAH	Updates to the road network were made in the following counties: Cache, Carbon, Wasatch

State	TRUCK-SPECIFIC UPDATES
ARIZONA	Truck through-travel restrictions were updated in the following areas: Sedona
CALIFORNIA	Posted weight limits were reviewed and updated
NEW MEXICO	Truck through-travel restrictions were updated in the following areas: Bloomfield, Raton

CANADA

Province	NEW CONSTRUCTION & OTHER UPDATES
ALBERTA	• Updates to the road network were made in the following places: Brooks , Crossfield , Camrose , Canmore , High River , Okotoks , Sylvan Lake
BRITISH COLUMBIA	Updates to the road network were made in the following places: Kelowna, Prince George
MANITOBA	 Updates to the road network were made in the following places: Winnipeg, Brokenhead 4
NEW BRUNSWICK	• Updates to the road network were made in the following place: Saint John
NEWFOUNDLAND & LABRADOR	Updates to the road network were made in the following place: Corner Brook
NOVA SCOTIA	 Updates to the road network were made in the following places: Cape Breton, Kentville, New Glasgow, Truro Larry Uteck Boulevard, Brookline Drive and Broad Street Roundabout – The intersection of Larry Uteck Boulevard, Brookline Drive and Broad Street was reconfigured into a roundabout. Bedford, NS 44.708262N, 63.708973W
ONTARIO	 Updates to the road network were made in the following places: Brockville, Elliot Lake, Ingersoll, Frontenac Islands, Kingston, New Tecumseth, North Bay, Petawawa, Hiawatha First Nation, Tillsonburg, Toronto ON-400 and ON-89 Ramp – New ramp connecting southbound ON-400 to ON-89. Innisfil, ON 44.199315N, 79.654794W
QUEBEC	• Updates to the road network were made in the following places: Drummondville, Joliette, Quebec, Salaberry-de-Valleyfield, Shawinigan, Sherbrooke, Ascot Corner, Compton, Hatley, Magog, North Hatley, Orford, Saint Denis de Brompton, Stoke, Val-Joli, Waterville
SASKATCHEWAN	Updates to the road network were made in the following places: North Battleford, Lumsden Beach, Saskatoon, Yorkton

Province	TRUCK-SPECIFIC UPDATES		
BRITISH COLUMBIA	 Truck through-travel restrictions were updated in the following areas: Parksville 		
NEW BRUNSWICK	 Posted weight limits were reviewed and updated Truck through-travel restrictions were updated in the following areas: Campbellton, Moncton 		

NEWFOUNDLAND & LABRADOR	•	Posted weight limits were reviewed and updated			
MANITOBA	•	Truck through-travel restrictions were updated in the following areas: La Broquerie, Morden, Ritchot, Selkirk, Ste Anne			
ONTARIO	•	Truck through-travel restrictions were updated in the following areas: Aylmer, Muskoka Lakes, Penetanguishene, Shelburne			
PRINCE EDWARD ISLAND	•	Posted weight limits were reviewed and updated			

MEXICO

There are no changes to report for this region.

PUERTO RICO

There are no changes to report for this region.

US VIRGIN ISLANDS

There are no changes to report for this region.



2022 Q2 North America ZIP/Postal Code & City Point Data

Coverage & Statistics

We maintain an extensive database of city points, ZIP codes, and postal codes in order to provide accurate geocoding in all of our products. This data currently covers:

Country	Number of City Points	Number of ZIP/Postal Codes	
UNITED STATES	191,264	51,317	
PUERTO RICO	2,280	207	
US VIRGIN ISLANDS	251	26	
CANADA	18,024	875,872	
MEXICO	56,977	120,457	

Summary of Updates

Туре	Summary	
ADDITIONS	 8 new US zip codes or acceptable names 	
CHANGES	 5 key zip corrections 	

Additions

These codes were added to the data as new codes or new acceptable names to an existing code or city location.

U.S. ZIP Codes Added:

- 15681 Loyalhanna, PA, Indiana
- 37051 Slayden, TN, Dickson
- 56980 Parcel Return Service, DC, District of Columbia
- 56981 Parcel Return Service, DC, District of Columbia
- 56982 Parcel Return Service, DC, District of Columbia
- 56983 Parcel Return Service, DC, District of Columbia
- 56984 Parcel Return Service, DC, District of Columbia
- 56985 Parcel Return Service, DC, District of Columbia

Other Updates

Key ZIP Related

Key ZIP Changes:

Key ZIPs are the top geocoded ZIP Code match when using the pick list for cities. If you don't use the pick list, this is the default ZIP Code match.

Key ZIP Corrections:

- 53562 Middleton, WI, Dane
- 53593 Fitchburg, WI, Dane
- 54155 Hobart, WI, Brown
- 54914 Grand Chute, WI, Outagamie
- 55123 Eagan, MN, Dakota



2022 Q2 North America SPLC Data

Coverage & Statistics

Standard Point Location Codes (SPLC) are unique numbers assigned to locations originating and receiving freight in North America. Currently we have 112,612 SPLC codes in accordance with the National Motor Freight Traffic Association, which owns and maintains this data.

Summary of Updates

Туре	Summary		
ADDITIONS	47 SPLC codes added		
CHANGES	3 SPLC locations changed to better align them with their service area		
DELETIONS	1 SPLC code deleted		

Additions

These codes were added to the data as new codes or a new acceptable name to an existing code.

- 191470301 Equilon IMTT Bayonne Terminal, NJ, Hudson
- 194144306 Dow Chemical Carteret Refinery, NJ, Middlesex
- 198546309 Baron PBF Paulsboro Refinery, NJ, Gloucester
- 221356304 Baron PBF Delaware City Refinery, DE, New Castle
- 221356305 BPPNA PBF Delaware City Refinery, DE, New Castle
- 234000316 BPPNA Apex Center Point Terminal, MD, Baltimore City
- 234000317 BPPNA Buckeye Baltimore Terminal, MD, Baltimore City
- 234000318 BPPNA Nustar Baltimore Terminal, MD, Baltimore City
- 250661305 Equilon KM Newington Terminal, VA, Fairfax
- 256754000 BPPNA Plains Yorktown Terminal, VA, York
- 257500311 Equilon KM Richmond VA Terminal, VA, Richmond City
- 343100306 Baron PBF Toledo Refinery, OH, Lucas
- 384184310 Oiltanking Omega Partners Terminal, IL, Will
- 447842305 BPPNA Buckeye Charleston Terminal, SC, Charleston
- 461465000 Epic Aviation Savannah Refinery, GA, Chatham
- 461467000 BP Products Savannah North Terminal, GA, Chatham

- 461468000 BPPNA IMTT Savannah North Terminal, GA, Chatham
- 491200325 Epic Aviation Jacksonville Refinery, FL, Duval
- 584060302 Phillips 66 Magellan Olathe Terminal, KS, Johnson
- 644145000 Equilon Colonial Baton Rouge Terminal, LA, East Feliciana
- 644800310 Innovative Baton Rouge EM Refinery, LA, East Baton Rouge
- 644960000 Equilon Placid Refinery, LA, West Baton Rouge
- 646123305 Equilon Shell Norco Refinery, LA, St. Charles
- 646143301 Dow Chemical Hahnville Refinery, LA, St. Charles
- 646143302 Third Coast Dow Hahnville Refinery, LA, St. Charles
- 684773305 Biomass Pemex Refinery, TX, Harris
- 684910000 Equilon Enterprise Houston Refinery, TX, Harris
- 684919000 Califuels Lukoil Houston Terminal, TX, Harris
- 686180301 BPPNA GCC Galveston Reinery, TX, Galveston
- 688240301 Marathon El Paso Refinery, TX, El Paso
- 706720305 AEG Calumet Great Falls Refinery, MT, Cascade
- 706720306 Vetjet Calumet Great Falls Refinery, MT, Cascade
- 744150310 AEG Aurora Terminal, CO, Adams
- 744150311 Phillips 66 Aurora Terminal, CO, Adams
- 744189307 Vetjet Comm City Phillips Terminal, CO, Adams
- 746693301 Fort Carson Vehicle Fuel Facility, CO, El Paso
- 762800316 Marathon Salt Lake City Refinery, UT, Salt Lake
- 810100306 Marathon Anchorage Refinery, AK, Anchorage
- 812067301 Marathon Kenai Refinery, AK, Kenai Peninsula
- 844354000 Marathon Anacortes Refinery, WA, Skagit
- 876145302 Moffett Phillips San Francisco Refinery, CA, Contra Costa
- 883178327 Moffett Phillips Los Angeles Refinery, CA, Los Angeles
- 883245333 Marathon Carson Refinery, CA, Los Angeles
- 883245334 AEG KM Watson Station, CA, Los Angeles
- 883660333 Vopak Terminal Long Beach, CA, Los Angeles
- 883660334 Third Coast Vopak Terminal Long Beach, CA, Los Angeles
- 883674306 Innovative Chevron El Segundo Refinery, CA, Los Angeles

Changes

The locations of these codes were changed to better align them with their service area.

SPLC Location Corrections:

- 215696000 Saltsburg, PA, Indiana
- 325582000 Grand Chute, WI, Outagamie
- 436410000 Cumberland Furnace, TN, Dickson

Deletions

These SPLC codes were discontinued by the governing authority and removed from the data, including the removal of an acceptable name or the code itself. Removals can be due to the SPLC codes official cancellation or the removal of a previously acceptable name that is no longer being accepted.

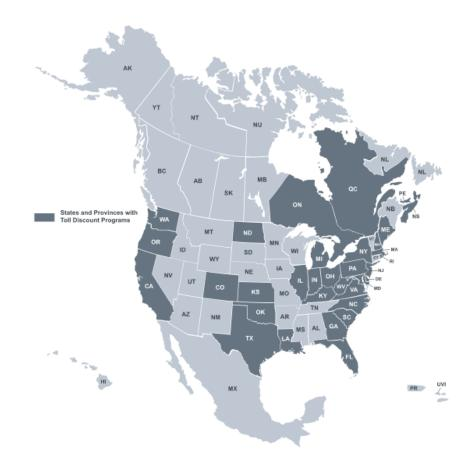
• 167530602 I-91 Exit 8 Shopping Mall, CT, New Haven



2022 Q2 North America Toll Data

Coverage & Statistics

We maintain 2956 physical toll plaza locations across North America. At each toll plaza, toll costs for cash and discount toll programs, ticket and barrier systems, time of day variations, and vehicle dimensions based on weight, axle count, and trailer count are modeled depending on how the tolling authority set rates.



Toll Discount Programs

Many tolling authorities offer standard discount plans to receive discounted toll rates when traveling on participating roadways. Below is a list of the supported discount programs:

Discount Program	Valid In	Discount Program	Valid In
407 ETR Transponder	ON Canada	GeauxPass	LA
A25 Transponder	QC Canada	Good To Go	WA
A30 EXPRESS Transponder	QC Canada	GO-PASS	со
Beach Express GO VISIT	AL	I-Pass	IL
BreezeBy	OR	K-Tag	KS
Downbeach Express Pass	NJ	Laredo Trade Tag	ТХ
E-Fast Pass	ТХ	LeeWay	FL
E-Pass	ТХ	MACPASS	NS
E-Pass Canada	NS Canada	NC Quick Pass	NC
ExpressPass	NY, ON Canada	NEXPRESS TOLL	MI, ON Canada
EXpressToll	СО	Palmetto Pass (PAL PASS)	SC
EZ Tag	ТХ	Peach Pass	GA
EZPass	DE, IL, IN, KY, ME, MD, MA, NH, NJ, NY, NC, OH, PA, RI, VA, WV	PikePass	ок
EZPass-MA	МА	RiverLink	IN, KY
EZPass-MD	MD	StraitPASS	PEI Canada
EZPass-ME	ME	SunPass	FL
EZPass-NJ	NJ	TollTag	LA, TX
EZPass-NY	NY	ТхТад	ТХ
EZPass-WV	WV		
FasTrak	CA		

Summary of Updates

Region	Updates to Toll Road
UNITED STATES	
NEW YORK	Kingston-Rhinecliff Bridge - rates increase as of 5/1/2022
	Mid-Hudson Bridge - rates increase as of 5/1/2022
	Newburgh – Beacon Bridge rates increase as of 5/1/2022
	• Purple Heart Veterans Memorial Bridge - rates increase as of 5/1/2022
	Rip Van Winkle Bridge - rates increase as of 5/1/2022

Other Toll-Related Updates

Other toll related updates:

 In Ontario, on the 407-ETR toll road, tolls were permanently removed from Highway 412 and Highway 418 segments of the road as of 4/4/2022. Currently tolls only exist on Highway 407 from QEW Way



2022 Q2 North America Places Data

Coverage & Statistics

Trimble MAPS products provide the ability to search, display and route to millions of business points of interest. Called "Places," these locations are verified by Data Axle®, a leading provider of business data. Trimble MAPS also maintains a unique set of truck-specific Places including truck stops, intermodal terminals, weigh stations and rest areas. Places are located strategically for truck access and provide a safe way for drivers to access businesses most relevant to them.

	CoPilot	CoPilot Truck	PC*MILER
NORTH AMERICA*	5,916,749	6,132,289	13,117,443

* Most Place coverage currently limited to U.S. and Canada

Truck-Specific Places - Count per Category

This list highlights exclusive Place types from the total Place data available in this dataset:

NUMBER OF PLACES			
BORDER CROSSINGS	3,072		
CAT SCALES™	1,831		
DIESEL EXHAUST FLUID	1,672		
DISTRIBUTION CENTERS	77,144		
MANUFACTURING PLANTS	42,783		
INTERMODAL FACILITIES	281		
LCV LOTS	60		
REST AREAS	2,910		
TRUCK STOPS	7,400		
TRUCK WASHES	635		
WALMART OVERNIGHT PARKING	1,457		
WEIGH STATIONS	1,050		

Summary of Updates

• An update of all Data Axle[®] Places was conducted on all major Place categories in the U.S. and Canada including but not limited to: Hotels, Restaurants, Gas Stations, Entertainment, Medical and Retail.

Truck-Specific Place Updates

This list highlights exclusive Place types from the total Place data available in this dataset:

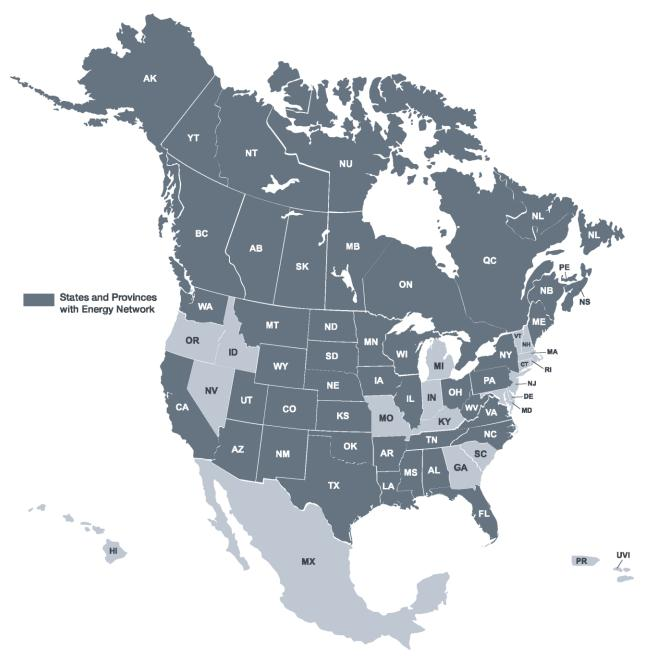
SELECT PLACE UPDATES				
BORDER CROSSINGS*	All border locations were updated			
DISTRIBUTION CENTERS	1,833 new locations were added to the database			
STATE WEIGH STATIONS	2 new locations were added to the database			
TRUCK STOPS	 10 new location was added to the database 			
MANUFACTURING PLANTS	894 new locations were added to the database			

* Border defined as any changes in jurisdiction between states, provinces or countries.



2022 Q2 North America Energy Data

Coverage & Statistics



The following states/provinces have existing energy network (lease roads) and Places:

REGION	NETWORK	PLACE TYPES			
		WELL	FACILITY	LAND SURVEY ADDRESS	
UNITED STATES					
ALABAMA	✓				
ALASKA	✓	✓			
ARIZONA	✓				
ARKANSAS	✓	✓		\checkmark	
CALIFORNIA	✓	✓		\checkmark	
COLORADO	\checkmark	√	✓	✓	
FLORIDA	\checkmark				
ILLINOIS	✓				
IOWA	✓				
KANSAS	✓	✓			
LOUISIANA	\checkmark	✓	\checkmark	\checkmark	
MAINE	✓				
MINNESOTA	✓				
MISSISSIPPI	✓	✓		\checkmark	
MONTANA	✓	✓	\checkmark	\checkmark	
NEBRASKA	\checkmark				
NEW MEXICO	✓	✓	✓	\checkmark	
NEW YORK	\checkmark	\checkmark			
NORTH	\checkmark				
CAROLINA					
NORTH DAKOTA	✓	✓	 ✓ 	✓	
OHIO	✓	✓		✓	
OKLAHOMA	✓	✓	 ✓ 	✓	
PENNSYLVANIA	✓	✓			
SOUTH DAKOTA	✓				
TENNESSEE	✓				
TEXAS	✓	✓			
UTAH	✓	✓	✓	✓	
VIRGINIA	✓				
WASHINGTON	✓				
WEST VIRGINIA	✓	✓			
WISCONSIN	✓		ļ		
WYOMING	✓	✓	✓	✓	
CANADA					
ALBERTA	\checkmark	✓	✓	\checkmark	
BRITISH	✓	✓	✓	✓	
COLUMBIA			*		
MANITOBA	✓	✓		\checkmark	
NEW	\checkmark				
BRUNSWICK			ļ		
NEW LABRADOR	✓				

NORTHWEST	✓		
TERRITORIES			
NOVA SCOTIA	\checkmark		
NUNAVUT	\checkmark		
ONTARIO	\checkmark		
PRINCE EDWARD			
ISLAND	v		
QUEBEC			
SASKATCHEWAN	\checkmark	✓	\checkmark
YUKON	1		
TERRITORY	•		

Section

Contact Information

Contact

PC*MILER Technical Support

- H: 8:00 AM 5:00 PM Eastern Time, Monday-Friday, except U.S. holidays
- P: 800-377-6453, ext. 2
- P: 609-683-0220, ext. 2 (outside the U.S.)
- W: https://support.pcmiler.com

PC*MILER Sales

- H: 9:00 AM 5:00 PM Eastern Time, Monday-Friday, except U.S. holidays
- P. 800-377-6453, ext. 1
- P: 609-683-0220, ext. 1 (outside the U.S.)
- W: Contact Us

About Trimble MAPS

Trimble MAPS provides global map-centric technology dedicated to transforming journeys through innovative routing, scheduling, visualization and navigation solutions. Built on map data and a routing engine designed specifically for commercial vehicles, its development platform and trusted products are made for a broad range of industries, workforces and fleets of all sizes. The Trimble MAPS brands including PC*MILER, CoPilot and Appian are the foundation for safe and efficient journeys worldwide—one driver, one vehicle, one fleet at a time. Trimble MAPS is a Division of Trimble: maps.trimble.com.



MAPS | Maps & Applications for Professional Solutions