2023 Q1.2 Map Release Notes

++++++++

1 + + +

## **NORTH AMERICA**



DISCLAIMER: Not all data components are available in all products or solutions. Additional licenses may apply for specific data content.

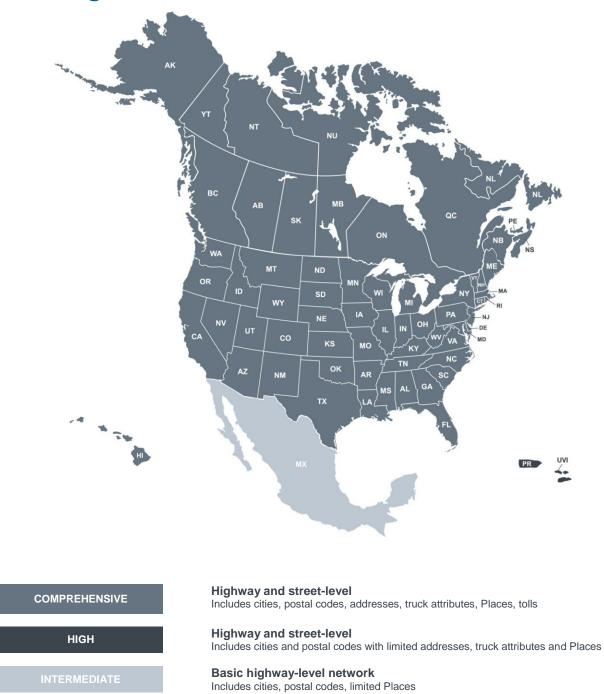
© 2023, Trimble Inc. All rights reserved Trimble, the Globe & Triangle Logo, PC\*MILER, CoPilot, Appian, and MileOn are trademarks of Trimble Inc., registered in the United States Patent and Trademark Office and/or in other countries. All other trademarks are the property of their respective owners.

## **Table of Contents**

1.	General Routing and Map Data	3
2.	ZIP/Postal Code & City Point Data	15
3.	SPLC Data	25
4.	Toll Data	30
5.	Places Data	33
6.	Energy Data	35
7.	Contact Information	38

# 2023 Q1.2 North America General Routing and Map Data

## **Coverage & Statistics**



		T-LEVEL K IN MILES		AY-LEVEL K IN MILES	LEVEL OF
	23Q1.2	previous	23Q1.2	previous	COVERAGE
UNITED STATES	7,072,107	7,067,967	875,724	875,442	Comprehensive
PUERTO RICO	26,026	26,026	3,080	3,080	High
US VIRGIN ISLANDS	1,386	1,386	199	199	High
CANADA	965,436	965,332	143,477	143,432	Comprehensive
MEXICO	368,110	368,107	98,606	98,606	Intermediate

	ADDRESS COVERAGE*		
	23Q1.2	23Q1.1	
UNITED STATES	3,326,326 miles of addressed roads	3,326,465 miles of addressed roads	
PUERTO RICO	1,675 miles of addressed roads	1,675 miles of addressed roads	
US VIRGIN ISLANDS	There are no addressed roads in the US Virgin Islands at this time		
CANADA	288,935 miles of addressed roads	288,932 miles of addressed roads	
MEXICO	There are no addressed roads in Mexico at this time		

\*Excludes highways and any other roads that don't have actual house numbers.

## **Summary of Key Updates**

Updates in this North America data release include:

- Updates to the road network were made in **100 counties**
- 27 new construction road projects were added
- Truck attributes were updated; totaling more than 900,000 miles
- Truck through-travel restrictions were updated within 76 city limits
- Weight limits were updated in Connecticut, Nova Scotia, Virginia, Washington, Wyoming
- Posted vertical clearances were reviewed and updated in Colorado
- Tolls were updated to reflect new rates in New Jersey, Oklahoma, Quebec, Virginia
- City points and postal codes were updated for the US and Canada
- **7,297 new POIs** were added to the Places Database (3,140 distribution centers, 2,602 retail storefront, 1,306 manufacturing plants, 1 rest areas, 194 truck repairs, and 54 truck stops)
- 6,095 new site locations were coded (2,567 distribution centers, 2,245 retail storefront, 3 intermodal facilities, 1,193 manufacturing plants, 1 rest areas, 23 truck repairs, and 63 truck stops)
- More than **1175 customer reported issues** were fixed
- More than **275 miles of new highway-level** network was added to the United States

## **Select Regional Updates**

The release notes are grouped into the following regions. Please note that only select updates are summarized. Other enhancements may also be included in this release.



## ALASKA

There are no changes to report for this region.

Region	<b>NEW CONSTRUCTION &amp; OTHER UPDATES</b>
ALASKA	<ul> <li>Updates to the road network were made in the following counties: Ketchikan Gateway Borough, North Slope Borough, Petersburg Borough, Skagway Municipality, Yakutat City and Borough</li> </ul>

Region	TRUCK-SPECIFIC UPDATES
ALASKA	Truck through-travel restrictions were updated in the following areas:     North Pole

## **EASTERN** region

State	NEW CONSTRUCTION & OTHER UPDATES
DELAWARE	• Updates to the road network were made in the following county: Kent
MARYLAND	Updates to the road network were made in the following counties: <b>Frederick, Harford, Prince Georges</b>
NEW HAMPSHIRE	• Updates to the road network were made in the following county: Merrimack
NEW JERSEY	• Updates to the road network were made in the following county: Union
PENNSYLVANIA	• Updates to the road network were made in the following counties: Butler, Chester, Clarion, Crawford, Delaware, Erie, Forest, Greene, Indiana, Jefferson, Lackawanna, Lancaster, Lebanon, Lehigh, Luzerne, Lycoming, Mercer, Monroe, Montgomery, Northumberland, Philadelphia, Pike, Potter, Schuylkill, Somerset, Washington, Westmoreland, York
VERMONT	• Updates to the road network were made in the following county: Chittenden
VIRGINIA	Updates to the road network were made in the following county:     Spotsylvania

State	TRUCK-SPECIFIC UPDATES
CONNECTICUT	<ul> <li>Posted weight limits were reviewed and updated</li> <li>Truck through-travel restrictions were updated in the following areas: Suffield</li> </ul>
NEW YORK	<ul> <li>Truck through-travel restrictions were updated in the following areas: Brockport, Elmsford, Medina, Penn Yan, Scotia</li> </ul>
PENNSYLVANIA	• Truck through-travel restrictions were updated in the following areas: Akron Borough, Blair, Decatur Township, Glassport Borough, Greene Township, Jenkins Township, Lake City Borough, Lewistown, Lower Mount Bethel Township, Macungie Borough, Marlborough Township, Mount Pocono Borough, New Freedom Borough, Peters Township, Quarryville Borough, Scottdale Borough, Summerhill Borough, Union Township (Berks Co), Upper Burrell Township, White Deer Township
VIRGINIA	Posted weight limits were reviewed and updated
WEST VIRGINIA	Truck through-travel restrictions were updated in the following areas:     Moundsville

## HAWAII

There are no changes to report for this region

## **MIDWEST region**

State	NEW CONSTRUCTION & OTHER UPDATES		
ILLINOIS	• Updates to the road network were made in the following county: <b>Boone</b>		
INDIANA	<ul> <li>West Stones Crossing Road and South Honey Creek Road Roundabout         <ul> <li>The intersection of West Stone Crossing Road and South Honey Creek Road was reconfigured into a roundabout. Greenwood, IN 39.578176N, 86.139776W</li> </ul> </li> <li>IN-252 and Cramertown Loop Roundabout – The intersection of IN-252 and Cramertown Loop was reconfigured into a roundabout. Martinsville, IN 39.423893N, 86.399422W</li> </ul>		
KENTUCKY	<ul> <li>Hands Pike Realignment – Hands Pike was realigned for a half mile between KY-17 and Old State 1501. Covington, KY <i>38.987554N, 84.528035W</i></li> <li>KY-461 and Colin Road Interchange – The junction of KY-461 and Colin Road was reconfigured from an at grade intersection to an above grade interchange. Shopville, KY <i>37.174498N, 84.485698W</i></li> </ul>		

MICHIGAN	<ul> <li>Updates to the road network were made in the following county: Macomb</li> <li>Winans Lake Road and Rickett Road Roundabout – The intersection of Winans Lake Road and Rickett Road was reconfigured into a roundabout. Brighton, MI 42.464083N, 83.766205W</li> <li>Orchard Lake Road and Orchard Place Shopping Center Entrance Roundabout – The intersection of Orchard Lake Road and the Orchard Place Shopping Center Entrance Roundabout – The intersection of Orchard Lake Road and the Orchard Place Shopping Center Entrance was reconfigured into a roundabout. Farmington, MI 42.52447N, 83.359933W</li> <li>Currie Road and 9 Mile Road Roundabout – The intersection of Currie Road and 9 Mile Road was reconfigured into a roundabout. Northville, MI 42.448263N, 83.591876W</li> <li>Beitner Road, West River Road and South Keystone Road Roundabout – The intersection of Beitner Road, West River Road and South Keystone Road was reconfigured into a roundabout. Traverse City, MI 44.677942N, 85.626766W</li> <li>North Keystone Road and Cass Road Roundabout – The intersection of North Keystone Road and Cass Road was reconfigured into a roundabout. Traverse City, MI 44.698046N, 85.618428W</li> </ul>
MINNESOTA	<ul> <li>Highway 2 Improvement Project – Five new Reduced Conflict Intersection between Pete Lane and County Route 9. Bemidji, MN 47.508976N, 94.962118W</li> </ul>
MISSOURI	<ul> <li>Updates to the road network were made in the following counties: Adair, Audrain, Buchanan, Howell, Jasper, Johnson, Lawrence, New Madrid, Pettis, Phelps, Ralls, Scott</li> </ul>
OHIO	<ul> <li>Updates to the road network were made in the following counties: Delaware</li> <li>OH-161, Old State 161 and Pleasant Valley Boulevard Roundabout – The intersection of OH-161, Old State 161 and Pleasant Valley Boulevard was reconfigured into a roundabout. Plain City, OH <i>40.105898N</i>, <i>83.251149W</i></li> <li>Berlin Station Road and Piatt Road Roundabout – The intersection of Berlin Station Road and Piatt Road was reconfigured into a roundabout. Delaware, OH <i>40.255736N</i>, <i>83.002126W</i></li> <li>OH-47 and OH-235 Roundabout – The intersection of OH-47 and OH-235 was reconfigured into a roundabout. De Graff, OH <i>40.351194N</i>, <i>83.908876W</i></li> <li>OH-57 and County Route 16 Roundabout – The intersection of OH-57 and County Route 16 was reconfigured into a roundabout. Wadsworth, OH <i>81.753523W</i>, <i>41.010212N</i></li> <li>County Route 237 and County Route 246 Roundabout – The intersection of County route 237 and County Route 246 was reconfigured into a roundabout. Bowling Green, OH <i>41.363555N</i>, <i>83.624695W</i></li> <li>Schneider Road and Royal Haven Road Roundabout – The intersection of Schneider Road and Royal Haven Road was reconfigured into a roundabout. Toledo, OH <i>41.608607N</i>, <i>83.616106W</i></li> <li>Schneider Road and Birchwood Avenue Roundabout – The intersection</li> </ul>

	of Schneider Road and Birchwood Avenue was reconfigured into a roundabout. Toledo, OH <i>41.608653N, 83.619603W</i>
	<ul> <li>Schneider Road and Brierheath Avenue Roundabout – The intersection of Schneider Road and Brierheath Avenue was reconfigured into a roundabout. Toledo, OH 41.608744N, 83.622222W</li> <li>George Halas Drive – George Halas Drive is a new road between Clearview Avenue and OH-687. Canton, OH 40.823151N, 81.398386W</li> <li>Champions Gateway and George Halas Drive Northwest – The</li> </ul>
	intersection of Champions Gateway and George Halas Drive Northwest was reconfigured into a roundabout. Canton, OH <i>40.823609N, 81.399615W</i>
	• Updates to the road network were made in the following counties: Sauk, Waushara, Wood
WISCONSIN	<ul> <li>WI-69 and County Route PB Roundabout – The intersection of WI-69 and County Route PB was reconfigured into a roundabout. Belleville, WI 42.927929N, 89.526957W</li> <li>US-61, US-14 and WI-35 Roundabout – The intersection of US-61, US-14 and WI-35 was reconfigured into a roundabout. La Crosse, WI 43.75204N, 91.201201W</li> </ul>

State	TRUCK-SPECIFIC UPDATES
ILLINOIS	• Truck through-travel restrictions were updated in the following areas: Anna
IOWA	• Truck through-travel restrictions were updated in the following areas: Albia, Fairfax, Le Claire
MINNESOTA	Truck through-travel restrictions were updated in the following areas: New Prague, St Michael
MISSOURI	<ul> <li>Truck through-travel restrictions were updated in the following areas: Berkely, Dexter, Marshfield, Maryville, Olivette, Pacific, Park Hills, Sikeston, St Ann, Webb City</li> </ul>
оню	Truck through-travel restrictions were updated in the following areas: Brookville, Canal Fulton, Kenton, Marysville, Moraine, Springboro, St Clairsville
WISCONSIN	Truck through-travel restrictions were updated in the following areas: Grand Rapids, Sheboygan Falls, Sturgeon Bay, Waukesha

## **NORTHWEST** region

State	NEW CONSTRUCTION & OTHER UPDATES
WASHINGTON	• Updates to the road network were made in the following counties: <b>Benton</b> , <b>Chelan</b> , <b>Grant</b> , <b>Skagit</b> , <b>Spokane</b> , <b>Thurston</b> , <b>Yakima</b>

State	TRUCK-SPECIFIC UPDATES	
WASHINGTON	<ul> <li>Posted weight limits were reviewed and updated</li> <li>Truck through-travel restrictions were updated in the following areas: Blaine, Bridgeport, Friday Harbor, Liberty Lake, Othello, Snohomish</li> </ul>	

## PLAINS and ROCKIES region

State	NEW CONSTRUCTION & OTHER UPDATES	
COLORADO	• Updates to the road network were made in the following county: Weld	
MONTANA	• US-87 and US-89 Roundabout – The intersection of US-87 and US-89 was reconfigured into a roundabout. Belt, MT <i>47.349068N</i> , <i>110.896647W</i>	
NORTH DAKOTA	• Updates to the road network were made in the following counties: <b>Burleigh</b> , <b>Cass, Grand Forks, Griggs, McHenry</b>	

State	TRUCK-SPECIFIC UPDATES	
COLORADO	Posted vertical clearances were reviewed and updated	
KANSAS	Truck through-travel restrictions were updated in the following areas:     Bonner Springs, Spring Hill (City)	
WYOMING	Posted weight limits were reviewed and updated	

## **SOUTH region**

State	NEW CONSTRUCTION & OTHER UPDATES	
ALABAMA	• Updates to the road network were made in the following county: Baldwin	
FLORIDA	<ul> <li>Updates to the road network were made in the following counties: Bay, Citrus, Clay, Columbia, Hamilton, Hendry, Highlands, Jackson, Sarasota, Seminole, Suwannee, Volusia, Walton</li> <li>FL-528 and FL-436 Interchange – The interchange of FL-528 and FL-436 has been reconfigured form a partial cloverleaf into flyovers. Orlando, FL 28.451511N, 81.308983W</li> </ul>	
GEORGIA	<ul> <li>Updates to the road network were made in the following counties: Cherokee, Glynn</li> </ul>	
NORTH CAROLINA	Updates to the road network were made in the following counties: Moore,     Pitt	
OKLAHOMA	<ul> <li>Updates to the road network were made in the following county: Wagoner</li> <li>I-44 Exit 221 – The interchange of I-44 and OK-66 was reconfigured with two new flyovers. Tulsa, OK <i>36.072538N</i>, <i>96.057705W</i></li> </ul>	
TENNESSEE	Updates to the road network were made in the following county: Shelby	
TEXAS	• Updates to the road network were made in the following county: Kendall	

State	TRUCK-SPECIFIC UPDATES	
GEORGIA	Truck through-travel restrictions were updated in the following areas:     McRae	
MISSISSIPPI	Truck through-travel restrictions were updated in the following areas:     Diamonhead, Indianola	
SOUTH CAROLINA	Truck through-travel restrictions were updated in the following areas:     Sumter	
TENNESSEE	• Truck through-travel restrictions were updated in the following areas: Hartsville, La Follette, Loudon	
TEXAS	Truck through-travel restrictions were updated in the following areas: Fort Stockton	

## SOUTHWEST region

State	NEW CONSTRUCTION & OTHER UPDATES	
ARIZONA	• Updates to the road network were made in the following county: Yavapai	
CALIFORNIA	<ul> <li>Updates to the road network were made in the following counties: Monterey, Orange, San Joaquin, Santa Cruz, Tulare</li> <li>I-80 and CA-12 Interchange – The interchange of I-80 and CA-12 has been reconfigured. Fairfield, CA 38.214469N, 122.140572W</li> </ul>	

State	TRUCK-SPECIFIC UPDATES	
NEVADA	<ul> <li>Truck through-travel restrictions were updated in the following areas: Yerington</li> </ul>	
NEW MEXICO	Truck through-travel restrictions were updated in the following areas:     Albuquerque	
UTAH	Truck through-travel restrictions were updated in the following areas:     Bluffdale	

## CANADA

Province	<b>NEW CONSTRUCTION &amp; OTHER UPDATES</b>
NOVA SCOTIA	• Updates to the road network were made in the following place: Halifax

Province	TRUCK-SPECIFIC UPDATES	
NEW BRUNSWICK	Truck through-travel restrictions were updated in the following areas: <b>St Stephen</b>	
NOVA SCOTIA	<ul> <li>Posted weight limits were reviewed and updated</li> </ul>	
ONTARIO	Truck through-travel restrictions were updated in the following areas: <b>Cambridge</b>	

## **MEXICO**

There are no changes to report for this region.

## **PUERTO RICO**

There are no changes to report for this region.

## **US VIRGIN ISLANDS**

There are no changes to report for this region.

# 2023 Q1.2 North America ZIP/Postal Code & City Point Data

## **Coverage & Statistics**

We maintain an extensive database of city points, ZIP codes, and postal codes in order to provide accurate geocoding in all of our products. This data currently covers:

Country	Number of City Points	Number of ZIP/Postal Codes
UNITED STATES	191,298	51,347
PUERTO RICO	2,280	207
US VIRGIN ISLANDS	251	26
CANADA	18,024	885,287
MEXICO	56,977	156,289

## **Summary of Updates**

Туре	Summary	
ADDITIONS	<ul> <li>4 new US zip codes or acceptable names</li> <li>11,706 new Canadian postal codes or acceptable names</li> <li>1 new city point added</li> </ul>	
CHANGES	<ul> <li>190 U.S. zip codes changed to better align them with their service area</li> <li>343,896 Canadian postal codes changed to better align with its service area</li> <li>4,683 Canadian postal code names changed</li> </ul>	
DELETIONS	<ul> <li>1 U.S. zip codes or acceptable names removed</li> <li>2,297 Canadian postal codes removed</li> </ul>	

## **Additions**

These codes were added to the data as new codes or new acceptable names to an existing code or city location.

#### U.S. ZIP Codes Added:

- 08620 Bordentown Township, NJ, Mercer
- 08620 Bordentwn Twp, NJ, Mercer
- 29180 Blythewood, SC, Fairfield
- 92707 Costa Mesa, CA, Orange

#### Mexican Postal Codes Added:

• There are no changes to the data in this dataset

#### Canadian Postal Codes Added:

- L9E 1X4 Milton, ON
- S4H 0W4 Weyburn , SK
- 11,704 Canadian postal codes added for annual update

#### **City Points Added:**

• Hurlburt Field, FL, Okaloosa

## Changes

#### U.S. ZIP Code Changes

#### **ZIP Code Location Adjustments:**

The locations of these postal codes were changed to better align them with their service area.

- 30042 Lawrenceville , GA , Gwinnett
- 30048 Lilburn , GA , Gwinnett
- 30065 Marietta , GA , Cobb
- 30099 Duluth , GA , Gwinnett
- 30109 Bowdon Junction , GA , Carroll
- 30111 Clarkdale , GA , Cobb
- 30112 Carrollton , GA , Carroll
- 30118 Carrollton , GA , Carroll
- 30154 Douglasville, GA, Douglas
- 30284 Sunny Side , GA , Spalding
- 30289 Turin , GA , Coweta
- 30320 Atlanta , GA , Clayton

- 30423 Daisy , GA , Evans
- 30438 Manassas , GA , Tattnall
- 30449 Oliver , GA , Screven
- 30459 Statesboro , GA , Bulloch
- 30514 Blairsville , GA , Union
- 30539 East Ellijay, GA, Filmer
- 30562 Mountain City , GA , Rabun
- 30597 Dahlonega , GA , Lumpkin
- 30603 Athens , GA , Clarke
- 30638 Farmington , GA , Oconee
- 30639 Franklin Springs , GA , Franklin
- 30703 Calhoun , GA , Gordon
- 30719 Dalton , GA , Whitfield
- 30722 Dalton , GA , Whitfield
- 30726 Graysville , GA , Catoosa
- 30732 Oakman , GA , Gordon
- 30756 Varnell , GA , Whitfield
- 30822 Perkins , GA , Jenkins
- 31319 Meridian , GA , McIntosh
- 31502 Waycross , GA , Ware
- 31515 Baxley, GA, Appling
- 31534 Douglas , GA , Coffee
- 31564 Waresboro , GA , Ware
- 31603 Valdosta , GA , Lowndes
- 31708 Albany, GA, Dougherty
- 31782 Putney, GA, Dougherty
- 31810 Geneva , GA , Talbot
- 32125 Daytona Beach , FL , Volusia
- 32126 Daytona Beach , FL , Volusia
- 32133 Eastlake Weir, FL, Marion
- 32135 Palm Coast , FL , Flagler
- 32138 Grandin , FL , Putnam
- 32158 Lady Lake , FL , Lake
- 32175 Ormond Beach , FL , Volusia
- 32183 Ocklawaha , FL , Marion
- 32185 Putnam Hall , FL , Putnam
- 32302 Tallahassee , FL , Leon
- 32315 Tallahassee , FL , Leon
- 32323 Lanark Village , FL , Franklin
- 32326 Crawfordville , FL , Wakulla
- 32329 Apalachicola , FL , Franklin

- 32361 Wacissa , FL , Jefferson
- 32362 Woodville , FL , Leon
- 32410 Mexico Beach, FL, Bay
- 32530 Bagdad , FL , Santa Rosa
- 32572 Milton , FL , Santa Rosa
- 32602 Gainesville , FL , Alachua
- 32614 Gainesville , FL , Alachua
- 32634 Fairfield , FL , Marion
- 32639 Gulf Hammock , FL , Levy
- 32644 Chiefland , FL , Levy
- 32654 Island Grove , FL , Alachua
- 32655 High Springs , FL , Alachua
- 33124 Miami , FL , Miami-Dade
- 33163 Miami , FL , Miami-Dade
- 33302 Fort Lauderdale , FL , Broward
- 33345 Fort Lauderdale , FL , Broward
- 33388 Plantation , FL , Broward
- 33463 Greenacres, FL, Palm Beach
- 33463 Lake Worth, FL, Palm Beach
- 33466 Lake Worth, FL, Palm Beach
- 33501 Jasper, AL, Walker
- 33574 Saint Leo, FL, Pasco
- 33583 Seffner , FL , Hillsborough
- 33593 Trilby , FL , Pasco
- 33679 Tampa, FL, Hillsborough
- 33730 Saint Petersburg , FL , Pinellas
- 33741 Saint Petersburg , FL , Pinellas
- 33775 Seminole, FL, Pinellas
- 33779 Largo , FL , Pinellas
- 33807 Lakeland , FL , Polk
- 33840 Eaton Park , FL , Polk
- 33846 Highland City , FL , Polk
- 33863 Nichols , FL , Polk
- 33877 Waverly , FL , Polk
- 33883 Winter Haven , FL , Polk
- 34267 Fort Ogden , FL , DeSoto
- 34270 Tallevast , FL , Manatee
- 34430 Dunnellon , FL , Marion
- 34447 Homosassa Spg, FL, Citrus
- 34447 Homosassa Springs, FL, Citrus
- 34487 Homosassa , FL , Citrus

- 34636 Istachatta , FL , Hernando
- 34639 Land O Lakes , FL , Pasco
- 34660 Ozona, FL, Pinellas
- 35055 Cullman , AL , Cullman
- 35055 Cullman , FL, Cullman
- 35055 Cullman, AL, Cullman
- 35055 Dodge City, FL, Cullman
- 35055 Good Hope, FL, Cullman
- 35056 Cullman , FL, Cullman
- 35070 Garden City , AL , Cullman
- 35149 Sycamore , AL , Talladega
- 35181 Watson , AL , Jefferson
- 35187 Wilton , AL , Shelby
- 35254 Birmingham , AL , Jefferson
- 35502 Jasper, AL, Walker
- 35560 Goodsprings , AL , Walker
- 35573 Kansas , AL , Walker
- 35577 Natural Bridge , AL , Winston
- 36361 Ozark, AL, Dale
- 36439 Excel , AL , Monroe
- 36455 Lockhart, AL, Covington
- 36470 Perdue Hill , AL , Monroe
- 36476 River Falls , AL , Covington
- 36543 Huxford , AL , Escambia
- 36640 Mobile , AL , Mobile
- 36663 Mobile , AL , Mobile
- 36671 Mobile , AL , Mobile
- 36675 Mobile , AL , Mobile
- 36702 Selma , AL , Dallas
- 36723 Boykin , AL , Wilcox
- 36741 Furman , AL , Wilcox
- 36753 Mc Williams , AL , Wilcox
- 36764 Nanafalia , AL , Marengo
- 36766 Oak Hill , AL , Wilcox
- 37320 Cleveland , TN , Bradley
- 37394 Viola , TN , Warren
- 37644 Elisabethton, TN, Carter
- 37719 Coalfield , TN , Morgan
- 37732 Elgin , TN , Scott
- 37733 Rugby , TN , Morgan
- 37748 Harriman, TN, Roane

- 37829 Oakdale, TN, Morgan
- 37845 Petros, TN, Morgan
- 37852 Robbins , TN , Scott
- 37854 Rockwood, TN, Roane
- 37864 Sevierville, TN, Sevier
- 37869 Sneedville, TN, Hancock
- 37872 Sunbright , TN , Morgan
- 37877 Talbott, TN, Hamblen
- 38010 Braden , TN , Fayette
- 38021 Crockett Mills , TN , Crockett
- 38036 Gallaway, TN, Fayette
- 38113 Memphis, TN, Shelby
- 38197 Memphis, TN, Shelby
- 38235 Mc Lemoresville , TN , Carroll
- 38238 Martin , TN , Weakley
- 38281 Union City, TN, Obion
- 38324 Clarksburg , TN , Carroll
- 38331 Eaton , TN, Gibson
- 38338 Gibson , TN , Gibson
- 38365 Pickwick Dam , TN , Hardin
- 38389 Yorkville , TN , Gibson
- 38679 Victoria, MS , Marshall
- 38738 Parchman, MS , Sunflower
- 38739 Dublin , MS , Coahoma
- 38749 Indianola, MS, Sunflower
- 38767 Rena Lara , MS , Coahoma
- 38774 Shelby , MS , Bolivar
- 38774 Shelby, MS, Bolivar
- 38776 Stoneville , MS , Washington
- 38781 Winstonville , MS , Bolivar
- 38820 Algoma , MS , Pontotoc
- 38835 Corinth , MS , Alcorn
- 38869 Sherman , MS , Pontotoc
- 38874 Toccopola , MS , Pontotoc
- 38877 Van Vleet , MS , Chickasaw
- 38880 Wheeler , MS , Prentiss
- 38947 North Carrollton , MS , Carroll
- 38966 Webb , MS , Tallahatchie
- 39077 Gallman , MS , Copiah
- 39098 Ludlow , MS , Scott
- 39283 Jackson , MS , Hinds

- 39288 Pearl , MS , Rankin
- 39302 Meridian , MS , Lauderdale
- 39303 Meridian , MS , Lauderdale
- 39304 Meridian , MS , Lauderdale
- 39324 Clara , MS , Wayne
- 39359 Sebastopol, MS, Scott
- 39404 Hattiesburg , MS , Forrest
- 39436 Eastabuchie , MS , Jones
- 39441 Laurel , MS , Jones
- 39442 Laurel , MS , Jones
- 39463 Nicholson , MS , Pearl River
- 39477 Sandersville , MS , Jones
- 39832 Cedar Springs , GA , Early
- 39885 Sasser, GA, Terrell

#### **ZIP Code Naming Adjustments:**

• There are no changes to the data in this dataset

#### **ZIP Code County Name Changes:**

• There are no changes to the data in this dataset

#### P.O. Box Only Designation Added:

• There are no changes to the data in this dataset

#### P.O. Box Only Designation Removed:

• There are no changes to the data in this dataset

#### **Mexican Postal Code Changes**

#### **Postal Code Location Adjustments:**

• There are no changes to the data in this dataset

#### **Postal Code Naming Adjustments:**

• There are no changes to the data in this dataset

#### **Canadian Postal Code Changes**

#### **Postal Code Location Adjustments:**

- L7A 1K9 Brampton, ON
- T9E 0W8 Nisku , AB
- 343,894 Canadian postal codes moved for annual update

#### **Postal Code Naming Adjustments:**

The names of these codes were changed and the new name is now reflected in the data.

• 4,683 Canadian postal code name changes for annual update

#### **City Point Changes**

#### City Points Moved:

The locations of these City Points were changed to better align them to a more geographical centralized location.

• There are no changes to the data in this dataset

#### **City Point Name Changes:**

• There are no changes to the data in this dataset

#### **City Point County Names Added:**

• There are no changes to the data in this dataset

#### **City Point County Name Changes:**

• There are no changes to the data in this dataset

### **Deletions**

These codes were removed from the data due to the code's official cancellation by the governing authority; removal of an erroneous duplicate point; a record with an erroneous county; a code's previously acceptable name that is no longer being accepted; or the removal of a record that is found to be a non-city.

#### **PO Box Only**

#### PO Box Only Changes:

PO Box only designations reflect ZIP codes serving PO Boxes with no carrier routes; these ZIP code points are treated as non-routable.

#### **PO Box Only Designations:**

• There are no changes to the data in this dataset

#### U.S. ZIP Codes Removed

• 01470 Groton, MS, Middlesex

#### **Mexican Postal Codes Removed**

• There are no changes to the data in this dataset

#### **Canadian Postal Codes Removed**

• 2,297 Canadian postal codes removed for annual update

#### **City Points Removed**

#### **Duplicate City Points Removed:**

• There are no changes to the data in this dataset

#### **Erroneous City Points Removed:**

• There are no changes to the data in this dataset

## **Other Updates**

#### **Key ZIP Related**

#### Key ZIP Changes:

Key ZIPs are the top geocoded ZIP Code match when using the pick list for cities. If you don't use the pick list, this is the default ZIP Code match.

#### **Key ZIP Corrections:**

• There are no changes to the data in this dataset

#### Key ZIP Designation Removed:

• There are no changes to the data in this dataset

#### **Key City Related**

#### Key City Changes:

Key Cities are the top geocoded city match when using the pick list for ZIP codes. If you don't use the pick list, this is the default city match. This designation coincides with USPS's 'Preferred City' designation for a ZIP code.

#### **Key City Corrections**

• There are no changes to the data in this dataset

#### Key City Designation Removed:

• There are no changes to the data in this dataset

# Section

# 2023 Q1.2 North America SPLC Data

## **Coverage & Statistics**

Standard Point Location Codes (SPLC) are unique numbers assigned to locations originating and receiving freight in North America. Currently we have 112,644 SPLC codes in accordance with the National Motor Freight Traffic Association, which owns and maintains this data.

## **Summary of Updates**

Туре	Summary	
ADDITIONS	28 new SPLC adds	
CHANGES	98 SPLC locations changed to better align them with their service area	
DELETIONS	1 SPLC naming correction	

## **Additions**

These codes were added to the data as new codes or a new acceptable name to an existing code.

- 165264301 SAK Buckeye Groton Terminal, CT, New London
- 171735301 Knolls Atomic Power Laboratory , NY , Saratoga
- 183444303 Steedpetro Apex Rochester Terminal , NY , Monroe
- 191470302 BPPNA IMTT Bayonne Terminal , NJ , Hudson
- 198546310 BPPNA PBF Paulsboro Refinery , NJ , Gloucester
- 261200304 SAK Citgo Chesapeake Terminal , VA , Chesapeake
- 396652302 Moffett 91FN1 East St Louis Phillips Terminal, IL , St. Clair
- 447842306 SAK Buckeye N Charleston Terminal , SC , Charleston
- 476177000 Vetjet Hunt Tuscaloosa Refinery , AL , Tuscaloosa
- 491200326 BP Products Centerpoint Jacksonville Terminal, FL , Duval
- 494995295 Naval Flight Demo Squadron Blue Angels , FL , Escambia
- 496137303 SAK VTTI Seaport Canaveral Terminal , FL , Brevard
- 503970305 Marathon Nustar Moorhead Terminal , MN , Clay
- 504442311 AEG Magellan Roseville Terminal , MN , Ramsey
- 518448000 Marathon Mandan Refinery , ND , Morton

- 588440303 Moffett 91FN1 Wichita Phillips 66 Terminal , KS , Sedgwick
- 612137307 Wynnewood Magellan N Little Rock Terminal , AR , Pulaski
- 612137308 AEG Magellan N Little Rock Terminal , AR , Pulaski
- 623170303 Moffett 91FN1 Ponca City Phillips Refinery , OK , Kay
- 629154000 Vetjet Wynnewood Refinery , OK , Garvin
- 653900305 AEG Calumet Shreveport Refinery , LA , Caddo
- 653900306 Vetjet Calumet Shreveport Refinery , LA , Caddo
- 658671303 Moffett 91FN1 Lake Charles Phillips Refinery , LA , Calcasieu
- 684460314 Equilon Colonial Port Arthur Terminal , TX , Jefferson
- 684775329 Lazarus ITC Pasadena Terminal, TX, Harris
- 684775330 SAK ITC Pasadena Terminal , TX , Harris
- 688280000 Lazarus Enlink Port Victoria Terminal , TX , Victoria
- 890560000 DFSP West Oahu , HI , Honolulu

## Changes

The locations of these codes were changed to better align them with their service area.

#### **SPLC Location Corrections:**

- 422150000 Sneedville , TN , Hancock
- 424940000 Harriman, TN, Roane
- 424980000 Rockwood , TN , Roane
- 425183000 Robbins , TN , Scott
- 425185000 Elgin , TN , Scott
- 425730000 Sunbright, TN, Morgan
- 425760000 Petros , TN , Morgan
- 425787000 Coalfield, TN, Morgan
- 425790000 Oakdale, TN, Morgan
- 432190000 Viola, TN, Warren
- 437485000 Clarksburg , TN , Carroll
- 437993000 Pickwick Dam , TN , Hardin
- 438537000 Yorkville , TN , Gibson
- 438560000 Eaton , TN, Gibson
- 438583000 Gibson , TN , Gibson
- 438820000 Crockett Mills , TN , Crockett
- 439713000 Braden , TN , Fayette
- 439717000 Gallaway, TN, Fayette
- 442750000 Winnsboro, SC, Fairfield
- 451140000 Mountain City, GA, Rabun
- 451790000 Franklin Springs , GA , Franklin

- 452360000 East Ellijay, GA, Filmer
- 453320000 Varnell , GA , Whitfield
- 453610000 Oakman , GA , Gordon
- 455487000 Lilburn , GA , Gwinnett
- 455590000 Farmington , GA , Oconee
- 456498000 Clarkdale , GA , Cobb
- 456933000 Bowdon Junction , GA , Carroll
- 457890000 Oliver , GA , Screven
- 457920000 Perkins , GA , Jenkins
- 459458000 Turin , GA , Coweta
- 461720000 Daisy , GA , Evans
- 461830000 Manassas , GA , Tattnall
- 464170000 Geneva , GA , Talbot
- 465280000 Meridian, GA, McIntosh
- 466440000 Waresboro , GA , Ware
- 468570000 Putney, GA, Dougherty
- 472340000 Cullman , AL , Cullman
- 472340000 Cullman , FL, Cullman
- 472340000 Cullman, AL, Cullman
- 472384000 Garden City , AL , Cullman
- 472722000 Watson , AL , Jefferson
- 472875000 Sycamore , AL , Talladega
- 472998000 Wilton , AL , Shelby
- 473567000 Natural Bridge , AL , Winston
- 473725000 Kansas , AL , Walker
- 473740000 Jasper, AL, Walker
- 473765000 Goodsprings , AL , Walker
- 476967000 Nanafalia , AL , Marengo
- 478323000 Boykin , AL , Wilcox
- 478342000 Furman , AL , Wilcox
- 478430000 River Falls , AL , Covington
- 478483000 Lockhart, AL, Covington
- 478778000 Perdue Hill , AL , Monroe
- 478783000 Excel , AL , Monroe
- 478917000 Huxford , AL , Escambia
- 481360000 Wheeler , MS , Prentiss
- 481912000 Sherman , MS , Pontotoc
- 481973000 Algoma , MS , Pontotoc
- 482139000 Victoria, MS , Marshall
- 482884000 Rena Lara , MS , Coahoma
- 482895000 Dublin , MS , Coahoma

- 482975000 Webb , MS , Tallahatchie
- 483220000 Van Vleet , MS , Chickasaw
- 485218000 Parchman, MS , Sunflower
- 485318000 Shelby, MS, Bolivar
- 485332000 Winstonville, MS, Bolivar
- 485419000 Stoneville , MS , Washington
- 486312000 Sebastopol, MS, Scott
- 486327000 Ludlow , MS , Scott
- 486773000 Clara , MS , Wayne
- 486815000 Sandersville , MS , Jones
- 486897000 Eastabuchie , MS , Jones
- 487527000 Gallman , MS , Copiah
- 488598000 Nicholson , MS , Pearl River
- 491843000 Grandin , FL , Putnam
- 491847000 Putnam Hall , FL , Putnam
- 493290000 Wacissa , FL , Jefferson
- 493370000 Woodville , FL , Leon
- 493730000 Crawfordville , FL , Wakulla
- 494592000 Mexico Beach , FL , Bay
- 494872000 Bagdad , FL , Santa Rosa
- 495187000 Island Grove , FL , Alachua
- 495768000 Gulf Hammock , FL , Levy
- 495934000 Fairfield , FL , Marion
- 495976000 Eastlake Weir , FL , Marion
- 496352000 Lady Lake , FL , Lake
- 497314000 Istachatta , FL , Hernando
- 497415000 Trilby , FL , Pasco
- 497446000 Saint Leo , FL , Pasco
- 497476000 Land O Lakes , FL , Pasco
- 497528000 Waverly , FL , Polk
- 497632000 Eaton Park , FL , Polk
- 497634000 Highland City , FL , Polk
- 497918000 Ozona, FL, Pinellas
- 498597000 Fort Ogden , FL , DeSoto
- 499440017 Sunrise, FL, Broward
- 612137305 BP Magellan North Little Rock Refinery, AR, Pulaski

#### **SPLC Name Correction:**

• 494759240 Hurlburt Field Air Force Facility FB4417, FL, Okaloosa

## **Deletions**

These SPLC codes were discontinued by the governing authority and removed from the data, including the removal of an acceptable name or the code itself. Removals can be due to the SPLC codes official cancellation or the removal of a previously acceptable name that is no longer being accepted.

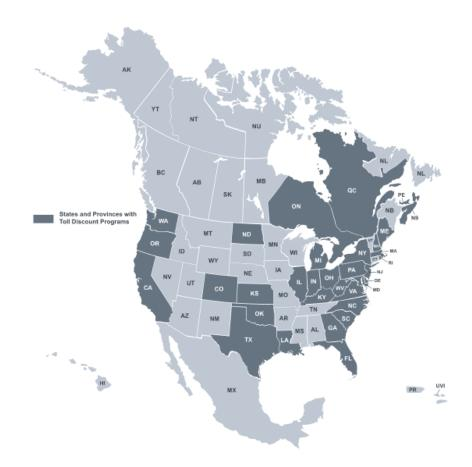
• There are no changes to the data in this dataset



# 2023 Q1.2 North America Toll Data

## **Coverage & Statistics**

We maintain 2978 physical toll plaza locations across North America. At each toll plaza, toll costs for cash and discount toll programs, ticket and barrier systems, time of day variations, and vehicle dimensions based on weight, axle count, and trailer count are modeled depending on how the tolling authority set rates.



## **Toll Discount Programs**

Many tolling authorities offer standard discount plans to receive discounted toll rates when traveling on participating roadways. Below is a list of the supported discount programs:

Discount Program	Valid In	Discount Program	Valid In
407 ETR Transponder	ON Canada	GeauxPass	LA
A25 Transponder	QC Canada	Good To Go	WA
A30 EXPRESS Transponder	QC Canada	GO-PASS	со
Beach Express GO VISIT	AL	I-Pass	IL
BreezeBy	OR	K-Tag	KS
Downbeach Express Pass	NJ	Laredo Trade Tag	ТХ
E-Fast Pass	ТХ	LeeWay	FL
E-Pass	тх	MACPASS	NS
E-Pass Canada	NS Canada	NC Quick Pass	NC
ExpressPass	NY, ON Canada	NEXPRESS TOLL	MI, ON Canada
EXpressToll	СО	Palmetto Pass (PAL PASS)	SC
EZ Tag	ТХ	Peach Pass	GA
EZPass	DE, IL, IN, KY, ME, MD, MA, NH, NJ, NY, NC, OH, PA, RI, VA, WV	PikePass	ОК
EZPass-MA	MA	RiverLink	IN, KY
EZPass-MD	MD	StraitPASS	PEI Canada
EZPass-ME	ME	SunPass	FL
EZPass-NJ	NJ	TollTag	LA, TX
EZPass-NY	NY	ТхТад	ТХ
EZPass-WV	WV		
FasTrak	CA		

## **Summary of Updates**

Region	Updates to Toll Road			
UNITED STATES				
	Corsons Inlet Bridge - rates increase as of 3/15/2023			
NEW JERSEY	Grassy Sound Bridge - rates increase as of 3/15/2023			
	Middle Thorofare Bridge- rates increase as of 3/15/2023			
	Ocean City-Longport Bridge - rates increase as of 3/15/2023			
	Townsends Inlet Bridge - rates increase as of 3/15/2023			
OKLAHOMA	Cherokee Turnpike – PlatePay rates increase as of 2/7/2023			
	Creek Turnpike – PlatePay rates increase as of 2/7/2023			
CANADA				
QUEBEC	A 30 Express Bridge - rates increase as of 2/1/2023			

## **Other Toll-Related Updates**

The following new road has been added to the map database along with their corresponding toll costs:

• N/A

Other toll related updates:

- In Oklahoma, Cherokee Turnpike and Creek Turnpike both went AET on 2/7/2023
- In Virginia, Dulles Toll Road went AET on 3/1/2023.

Section 6

# 2023 Q1.2 North America Places Data

## **Coverage & Statistics**

Trimble MAPS products provide the ability to search, display and route to millions of business points of interest. Called "Places," these locations are verified by Data Axle®, a leading provider of business data. Trimble MAPS also maintains a unique set of truck-specific Places including truck stops, intermodal terminals, weigh stations and rest areas. Places are located strategically for truck access and provide a safe way for drivers to access businesses most relevant to them.

	CoPilot	CoPilot Truck	PC*MILER
NORTH AMERICA*	5,972,359	6,244,490	13,432,360

\* Most Place coverage currently limited to U.S. and Canada

## **Truck-Specific Places - Count per Category**

This list highlights exclusive Place types from the total Place data available in this dataset:

NUMBER OF PLACES			
BORDER CROSSINGS	3,081		
CAT SCALES™	1,832		
DIESEL EXHAUST FLUID	1,378		
DISTRIBUTION CENTERS	90,957		
MANUFACTURING PLANTS	50,487		
INTERMODAL FACILITIES	288		
LCV LOTS	60		
REST AREAS	2,910		
TRUCK STOPS	7,477		
TRUCK WASHES	633		
WALMART OVERNIGHT PARKING	1,456		
WEIGH STATIONS	1,049		

## **Summary of Updates**

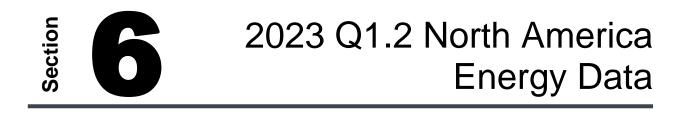
 An update of all Data Axle<sup>®</sup> Places was conducted on all major Place categories in the U.S. and Canada including but not limited to: Hotels, Restaurants, Gas Stations, Entertainment, Medical and Retail.

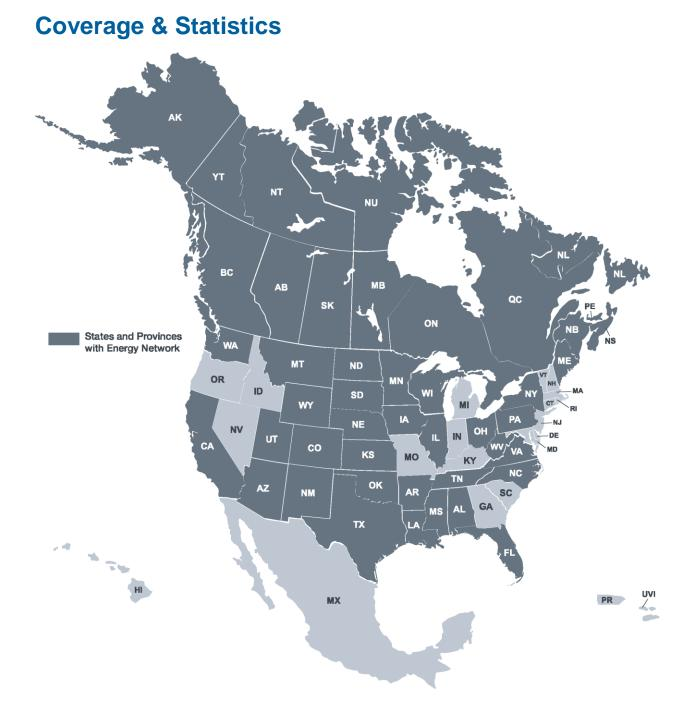
## **Truck-Specific Place Updates**

This list highlights exclusive Place types from the total Place data available in this dataset:

SELECT PLACE UPDATES			
BORDER CROSSINGS*	All border locations were updated		
DISTRIBUTION CENTERS	3,140 new locations were added to the database		
INTERMODAL FACILITIES	0 new locations were added to the database		
STATE WEIGH STATIONS	0 new locations were added to the database		
TRUCK STOPS	<ul> <li>54 new location was added to the database</li> </ul>		
REST AREAS	<ul> <li>1 new locations were added to the database</li> </ul>		
MANUFACTURING PLANTS	• 1,306 new locations were added to the database		
WALMART OVERNIGHT PARKING	0 new locations were added to the database		

\* Border defined as any changes in jurisdiction between states, provinces or countries.





The following states/provinces have existing energy network (lease roads) and Places:

REGION	NETWORK	PLACE TYPES		
		WELL	FACILITY	LAND SURVEY ADDRESS
UNITED STATES				
ALABAMA	✓			
ALASKA	✓	✓		
ARIZONA	✓			
ARKANSAS	✓	✓		✓
CALIFORNIA	✓	✓		✓
COLORADO	✓	✓	✓	✓
FLORIDA	✓			
ILLINOIS	✓			
IOWA	✓			
KANSAS	✓	✓		
LOUISIANA	✓	✓	<ul> <li>✓</li> </ul>	$\checkmark$
MAINE	✓			
MINNESOTA	✓			
MISSISSIPPI	✓	✓		✓
MONTANA	✓	✓	✓	✓
NEBRASKA	✓			
NEW MEXICO	✓	✓	✓	✓
NEW YORK	✓	✓		
NORTH				
CAROLINA	$\checkmark$			
NORTH DAKOTA	✓	✓	✓	$\checkmark$
OHIO	✓	✓		$\checkmark$
OKLAHOMA	✓	✓	✓	$\checkmark$
PENNSYLVANIA	✓	✓		
SOUTH DAKOTA	$\checkmark$			
TENNESSEE	✓			
TEXAS	✓	✓		
UTAH	✓	✓	✓	✓
VIRGINIA	✓			
WASHINGTON	$\checkmark$			
WEST VIRGINIA	✓	✓		
WISCONSIN	✓			
WYOMING	✓	✓	✓	✓
CANADA				
ALBERTA	✓	✓	✓	✓
BRITISH	✓	~	<b>√</b>	✓
COLUMBIA	<b>▼</b>	<b>v</b>	<b>v</b>	¥
MANITOBA	✓	✓		$\checkmark$
NEW	✓			
BRUNSWICK	<b>`</b>			

NEW LABRADOR	$\checkmark$		
NORTHWEST			
TERRITORIES	v		
NOVA SCOTIA	$\checkmark$		
NUNAVUT	$\checkmark$		
ONTARIO	$\checkmark$		
PRINCE EDWARD			
ISLAND	v		
QUEBEC			
SASKATCHEWAN	$\checkmark$	✓	$\checkmark$
YUKON	1		
TERRITORY	•		

## **Summary of Updates**

There are no changes to report at this time

Section

# **Contact Information**

## Contact

#### PC\*MILER Technical Support

- H: 8:00 AM 5:00 PM Eastern Time, Monday-Friday, except U.S. holidays
- P: 800-377-6453, ext. 2
- P: 609-683-0220, ext. 2 (outside the U.S.)
- W: https://support.pcmiler.com

#### **PC\*MILER Sales**

- H: 9:00 AM 5:00 PM Eastern Time, Monday-Friday, except U.S. holidays
- P. 800-377-6453, ext. 1
- P: 609-683-0220, ext. 1 (outside the U.S.)
- W: Contact Us

## **About Trimble MAPS**

Trimble MAPS provides global map-centric technology dedicated to transforming journeys through innovative routing, scheduling, visualization and navigation solutions. Built on map data and a routing engine designed specifically for commercial vehicles, its development platform and trusted products are made for a broad range of industries, workforces and fleets of all sizes. The Trimble MAPS brands including PC\*MILER, CoPilot and Appian are the foundation for safe and efficient journeys worldwide—one driver, one vehicle, one fleet at a time. Trimble MAPS is a Division of Trimble: maps.trimble.com.

